

Township of North Glengarry Community Improvement Plan



COMMUNITY • BEAUTIFICATION • PRESERVATION • REVITALIZATION

Prepared by the Township of North Glengarry
Adopted on February 5, 2016
Amended on July 9, 2018
Amended October 26, 2020
Amended October 12, 2021

"Our true destiny...is a world built from the bottom up by competent citizens living in solid communities, engaged in and by their places." - David W. Orr

PREAMBLE

The Township of North Glengarry is pleased to offer an initiative that aims to enhance the appeal of our community by offering property owners within the designated Community Improvement Areas, the opportunity to access funding to improve their buildings through the use of grants and loans made available for restoring and rehabilitating exterior facades, installing new signage, and improving landscaping features.

This Community Improvement Plan is a guide for property owners when considering funding options for their projects. The Plan outlines the eligibility criteria and the general guidelines to consider when undertaking an improvement project.

Applications for this program are available through the Township office, as well as on the Township website. The Arts, Culture and Heritage Committee (ACHC) was appointed by Council to review each application and recommend the awarding of financial incentives to Council. Each grant allocation and repayable loan is subject to Council approval.

ACKNOWLEDGMENTS

We gratefully acknowledge the following individuals and organizations for their contribution and assistance in the development of the North Glengarry Community Improvement Plan. We also wish to acknowledge the countless members of the community who committed their time, historical materials, and other resources during the course of the study and public consultations. Finally, we would like to highlight the contributions of Cecile Baird, Architect and Urban Designer, whose professional expertise and guidance was invaluable to the CIP process.

The Council of North Glengarry would like to recognize the efforts and involvement of community members, former committee members, and stakeholders in the creation and review of the Community Improvement Plan.

Contents

SEC	TION	I 1: NORTH GLENGARRY INCENTIVES	5	
1.	INT	RODUCTION	5	
1.	.1	Background	5	
1.	.2	Official Plan Provisions for a Community Improvement Plan	5	
2.	CO	MMUNITY IMPROVEMENT PLAN POLICIES	6	
2.	.1	Overview and purpose	6	
2.	.2	The CIP Process	6	
2.	.3	Ongoing Policy Goals and Objectives	8	
3.	LEGISLATIVE AND POLICY FRAMEWORK			
3.	.1	Municipal Act	10	
3.	.2	Planning Act Provisions for Community Improvement Plans	10	
3.	.3	Provincial Policy Statement (PPS), 2020	12	
3.	.4	United Counties of Stormont, Dundas and Glengarry Official Plan	13	
4.	CO	MMUNITY IMPROVEMENT AREAS	16	
4.	.1	Phase I: Urban Village Areas (Years 1 – 2)	16	
4.	.2	Phase II: Rural Hamlets (Year 3)	17	
4. In		Phase III: Commercial Fringe Areas, Industrial Zones, and Identified Buildings of Significant Heriest (Years 4 – 5 – 6)	_	
5.	INC	ENTIVE PROGRAMS	18	
5.	.1	General Program Requirements and Eligibility	18	
5.	.2	Overview of Financial Incentive Program	22	
	Pro	gram A - Planning and Design Grant Program	22	
	Pro	gram B - Building Improvement and Infill Grant Program	23	
	Pro	gram C - Commercial Signage, Civic Address Signage and Commercial Awning Grant Program	25	
	Program D - Landscaping and Public Art Grant Program			
	Program E - Building Permit & Planning Fee Grant Program			
	Program F - CIP Municipal Loan Program			
6.	DES	SIGN GUIDELINES	31	
6.	.1	Design Guidelines Goal & Objectives	31	

6.2		Si	gnage Guidelines	31				
	6.2.1		Special Provisions Applicable to Signage in Maxville	33				
	6.3	C	ommercial Awnings Guidelines	34				
	6.4	Fa	acade Restoration, Renovation and Improvement	35				
	6.5	La	andscaping and Public Art Guidelines	36				
	6.6	In	fill Projects	37				
7.	IM	PLE	MENTATION	38				
	7.1	Α	pprovals Committee Composition	38				
	7.2	Α	pplication Intake Process	38				
8.	M	٩RKI	ETING TOOLS	41				
9.	M	רומכ	ORING PROGRAM	42				
10	. AN	/IEN	DMENTS TO THE COMMUNITY IMPROVEMENT PLAN	43				
Ар	Appendix 1: Civic Address Signage44							
Ар	Appendix 2: Glossary of Terms45							
Ар	pend	lix 3	Re-Imagining Main Street Summary Reports	47				
Ар	Appendix 4: By-Law 32-2018 Designating the CIP Project Areas87							
Appendix 5: CIP Project Area Descriptions								
11	. Se	ctio	n Regional Incentives Program	113				
		1	INTRODUCTION AND CONTEXT	114				
		2.	FINANCIAL INCENTIVES	116				
		3	MONITORING, TERM, ANDAMENDMENTS	122				
		4	DEFINITIONS	122				
	Appe	ndix	6: Regional Incentives Program Area for the Township of North Glengarry	124				

SECTION 1: NORTH GLENGARRY INCENTIVES

1. INTRODUCTION

The Township of North Glengarry is a unique and vibrant community situated in a strategic location between the major urban centres of Montreal and Ottawa, with an unsurpassed quality of life reflected in the rural and small town character and enhanced by a commitment to preserving agricultural and natural resources, historical and cultural heritage and quality municipal services.



Mill Square Park, July 2017

1.1 BACKGROUND

The former and updated *Township of North Glengarry Strategic Plan* was developed by Council, with input from various stakeholders including senior officials, key business people and the general public, with the goal of addressing the various challenges and issues facing the Township, while emphasizing and building upon the strengths and opportunities of the community. Through the proactive engagement of the population, a series of objectives was set forth to establish a vision for North Glengarry based upon its natural environment, its recreational and cultural assets, its historical roots and its enviable proximity to major urban centres.

The implementation plan includes in its priorities, economic development interventions to promote an "Open for Business" corporate culture, while supporting cultural tourism opportunities, the arts, and heritage as methods of stimulating local economic development. The community also identified the need to revitalize the downtown cores, augment visibility, improve communications and address investment readiness.

In winter 2016, Township Council, under the auspices of the Official Plan, approved the implementation of a Community Improvement Plan (CIP) using the knowledge and perceptions not only of professionals, but also of the residents, interested associations, local entrepreneurs and workers, as well as the clientele who frequent the Community Improvement Project Areas. The North Glengarry Community Improvement Plan provides a framework to guide the community improvements within the Township moving forward.

1.2 OFFICIAL PLAN PROVISIONS FOR A COMMUNITY IMPROVEMENT PLAN

Only municipalities with community improvement policies in their Official Plans have the authority under the Ontario *Planning Act* to designate a Community Improvement Project Area (CIPA) and to develop a Community Improvement Plan (CIP). The Official Plan for the United Counties of Stormont, Dundas and Glengarry articulates the provisions for a CIP.

2. COMMUNITY IMPROVEMENT PLAN POLICIES

2.1 OVERVIEW AND PURPOSE

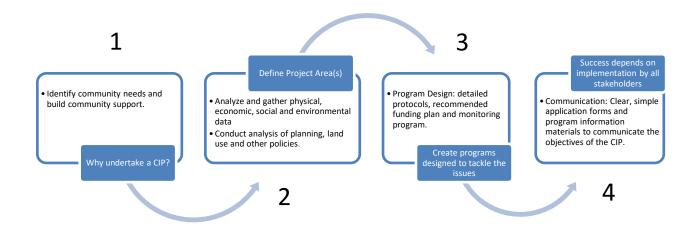
A Community Improvement Plan (CIP) is shaped by local needs and community priorities. It is a flexible, comprehensive and strategic planning tool that allows municipalities to direct funds and to implement physical, social, economic or environmental policy initiatives in a specifically defined project area.

The purpose of a CIP is to create incentive-based programs aimed at physical improvements to a building envelope, and/or signage, and/or visible landscaping features, the preservation and adaptive reuse of buildings of heritage value, and to space conversion projects that permit more mixed-use properties within the designated area while promoting ground-floor commercial occupancy. Though the primary goal of the CIP incentive-based program relates to facade and signage enhancements, Council, within the Community Improvement Project Areas may also acquire land for expanding public space.





2.2 THE CIP PROCESS



To ensure the Community Improvement Plan would be endorsed by the largest number of people involved, the Township of North Glengarry conscientiously worked on gathering information from the general public and diverse stakeholders, and on conducting a professional analysis of the varied contextual factors: physical, economic, social, environmental, and policy data.

In February 2015, a working group comprised of local stakeholders from Maxville and Alexandria was formed and meetings were held to develop the basic CIP framework. The scope, phasing and timeframe set forth by the working group were approved in principle by Council at a public meeting held on March 9, 2015, with the adoption of By-Law 65-2015 on December 14, 2015, formally designating the CIP Project Areas. By-Law 65-2015 can be found in Appendix 2.

In March and April 2015, a photographic catalogue of the Maxville and Alexandria Phase I CIP areas was carried-out, in order to have a snapshot in time of the physical characteristics that comprise the two downtowns. In addition, a comprehensive inventory of the architectural features and history of the buildings was undertaken by the Arts, Culture and Heritage Advisory Committee (ACHC) and an appeal to the population was put forth to gather historical photos of both Main Streets.

In May 2015, a qualitative survey was conducted to obtain a diagnostic of the commercial sector from the perspective of the business community. A questionnaire was also put forth to the public at large during the Home & Trade Show in Alexandria and the annual sidewalk sale in Maxville, by means of a short poll on the strengths of Main Street and recommendations for improvements to the area.

On June 23 and 24, 2015, the general population was invited to the *Town Hall: Re-Imagining Main Street* sessions held in Alexandria and in Maxville. During these public consultations more than 120 members of the community were informed of the steps that the Township was undertaking to develop a CIP. Through the use of historic and current photographs, participants were guided through an analysis the downtown environment and discussed the



elements which give Main Street its unique charm and flavour. They then broke into working groups to collectively brainstorm how they would re-imagine Main Street of the future. A summary of the Re-Imagining Main Street visioning exercise can be found in Appendix 1.

Following the publication of a Notice of a Public Meeting, town hall consultations were held on February 3 and 4, 2016, and the general population was once again encouraged to participate in

the Community Improvement Plan process by providing their feedback, prior to the adoption of CIP By-Law 05-2016 on February 8, 2016.

The Community Improvement Plan was developed in a transparent, open and inclusive manner with the population remaining engaged and informed throughout the process through the use of communication tools such as the designated Downtown Renewal webpage, Facebook posts, a newsletter inserted with the tax bill, press communiqués and verbal updates at Chamber of Commerce and Council meetings.

Following a year of successful implementation, during the first half of 2017, a comprehensive review of the North Glengarry Community Improvement Plan was carried out by the municipality to determine whether the incentive programs, phasing, CIP areas and the approvals process were best meeting the needs of the community and the applicants, and whether the municipal actions were achieving the goals set forth in the CIP. Consultations with CIP beneficiaries, the business community and citizens were held both formally through Town Hall meetings on September 20th and 21st, 2017 and informally through in-person discussions, telephone conversations and email exchanges. Through the careful monitoring of the Community Improvement Plan and the extensive community outreach, on October 10, 2017, the North Glengarry CIP was amended to enhance the variety of financial incentive programs offered, to better reflect the needs of the population, and to appropriately target the areas in need of revitalization. These amendments were necessary to encourage projects that may otherwise not have been realisable.

In 2018, the CIP was once again amended to include the United Counties of Stormont, Dundas and Glengarry's Regional Incentives Plan which offers incentives that are stackable with the Township's CIP programs.

In the Spring 2020, the Arts, Culture and Heritage Committee performed a review of the results of the CIP, evaluating the returns on each program. Due to COVID-19, the complete review was postponed. As a result, a public consultation was done in the Summer 2021 and a final version of the CIP was brought to Council on October 12, 2021.

2.3 ONGOING POLICY GOALS AND OBJECTIVES

The goal of the Community Improvement Plan (CIP) should be seen as a broader strategy for the economic development and diversification of the Township. The objectives of the CIP include (but are not limited to):

a) Encouraging private sector investment and the strengthening of the economic base, while providing a balanced opportunity for growth and settlement resulting in the competitiveness of North Glengarry;

- b) Increasing the tax assessment and revenues for the Township;
- c) Creating and retaining employment, shopping, recreation, tourism and living opportunities within the Township's downtown areas;
- d) Creating an attractive image of the Township that reflects, protects and promotes the local history, culture and heritage;
- e) Improving the appeal and condition of buildings and commercial signage;
- f) Re-appropriation of the downtown by the community through high quality pedestrianfriendly initiatives relating to lighting, way-finding signage, public art, landscaping features and street furniture.
- g) Promotion of Mill Pond through improved access to this shoreline from Main Street and Mill Square.
- h) Preservation, beautification and promotion of key public spaces, such as Mill Square and King George Park and their reinforcement as the heart of their respective downtown areas.
- i) Harmonious cohabitation of pedestrians and vehicles, through improvements to pedestrian crosswalks, sidewalks, parking, and a reduction in the nuisances caused by heavy truck traffic.

3. LEGISLATIVE AND POLICY FRAMEWORK

3.1 MUNICIPAL ACT

Section 106 (1) of the Municipal Act (2001) stipulates that: "a municipality shall not assist directly or indirectly any manufacturing business or other industrial or commercial enterprise through the granting of bonuses for that purpose." 2001, c. 25, s.106 (1).

Section 106 (2) of the Municipal Act further stipulates that:

"Without limiting subsection (1), the municipality shall not grant assistance by:

- a) giving or lending any property of the municipality, including money;
- b) guaranteeing borrowing;
- c) leasing or selling any property of the municipality at below fair market value;
- d) giving a total or partial exemption from any levy, charge or fee." 2001, c.25, s.106 (2).

3.2 Planning Act Provisions for Community Improvement Plans

Section 28 of the Ontario Planning Act (1990), allows municipalities with provisions in their officials plans relating to community improvement to designate by by-law a "community improvement project area" and prepare and adopt a "community improvement plan" for the community improvement project area.

In accordance with Section 28 of the Planning Act, once a community improvement plan (CIP) has come into effect, a municipality may:

- I. Section 28 (3):
 - (a) acquire land within the community improvement project area;
 - (b) hold land acquired before or after the passing of the by-law within the community improvement project area; and

Definitions under Section 28(1) of the Ontario Planning Act

"Community Improvement" means the planning or replanning, design or redesign, resubdivision, clearance, development or redevelopment, construction, reconstruction and rehabilitation, improvement or energy efficiency, or any of them, of a community improvement project area, and the provision of such residential, commercial, industrial, public, recreational, institutional, religious, charitable or other uses, buildings, structures, works, improvements or facilities, or spaces therefore, as may be appropriate or necessary; ("ameliorations communautaires")

"Community Improvement Plan" means a plan for the community improvement of a community improvement project area; ("plan d'améliorations communautaires")

"Community Improvement
Project Area" means a municipality
or an area within a municipality, the
community improvement of which
in the opinion of the council is
desirable because of age,
dilapidation, overcrowding, faulty
arrangement, unsuitability of
buildings or for any other
environmental, social or community
economic development reason.
("zone d'améliorations
communautaires")

R.S.O. 1990, c. P.13, s. 28 (1); 2001, c. 17, s. 7 (1, 2); 2006, c.23, s. 14 (1) (c) clear, grade or otherwise prepare the land for community improvement. R.S.O. 1990, c. P.13, s. 28 (3); 2001, c. 17, s. 7 (3); 2015, c. 26, s. 25.

II. Section 28 (6):

- (a) construct, repair, rehabilitate or improve buildings on land acquired or held by it in the community improvement project area in conformity with the community improvement plan, and sell, lease or otherwise dispose of any such buildings and the land appurtenant thereto;
- (b) sell, lease or otherwise dispose of any land acquired or held by it in the community improvement project area to any person or governmental authority for use in conformity with the community improvement plan. R.S.O. 1990, c. P.13, s. 28 (6); 2001, c. 17, s. 7 (6).
- III. Section 28 (7): For the purpose of carrying out a municipality's community improvement plan that has come into effect, the municipality may make grants or loans, in conformity with the community improvement plan, to registered owners, assessed owners and tenants of lands and buildings within the community improvement project area, and to any person to whom such an owner or tenant has assigned the right to receive a grant or loan, to pay for the whole or any part of the eligible costs of the community improvement plan. 2006, c. 23, s. 14 (8).

Section 28 (7.1) of the Planning Act stipulates that:

"For the purposes of subsection (7), the eligible costs of a community improvement plan may include costs related to environmental site assessment, environmental remediation, development, redevelopment, construction and reconstruction of lands and buildings for rehabilitation purposes or for the provision of energy efficient uses, buildings, structures, works, improvements or facilities. 2006, c. 23, s. 14 (8)."

Section 28 (7.3) of the Planning Act stipulates that:

"The total of the grants and loans made in respect of particular lands and buildings under subsections (7) and (7.2) and the tax assistance as defined in section 365.1 of the Municipal Act, 2001 or section 333 of the City of Toronto Act, 2006, as the case may be, that is provided in respect of the lands and buildings shall not exceed the eligible cost of the community improvement plan with respect to those lands and buildings. 2006, c. 23, s. 14 (8); 2006, c. 32, Sched. C, s. 48 (3)."

3.3 Provincial Policy Statement (PPS), 2020

Provincial Policy Statements (PPS) are issued by the Government of Ontario under the Planning Act to provide direction on matters of provincial interest as they relate to planning and development. The latest PPS was issued in 2020 and sets out the government's land use vision for building strong and healthy communities through the three lenses of sustainability: economy, environment and society.

Section 1.1.1 supports the development and maintenance of healthy, liveable and safe communities by:

- a) promoting efficient development and land use patterns which sustain the financial well-being of the Province and municipalities over the long term;
- accommodating an appropriate affordable and market-based range and mix of residential types (including single-detached, additional residential units, multi-unit housing, affordable housing and housing for older persons), employment (including industrial and commercial), institutional (including places of worship, cemeteries and long-term care homes), recreation, park and open space, and other uses to meet longterm needs;
- avoiding development and land use patterns which may cause environmental or public health and safety concerns;
- d) avoiding development and land use patterns that would prevent the efficient expansion of settlement areas in those areas which are adjacent or close to settlement areas;
- e) promoting the integration of land use planning, growth management, transitsupportive development, intensification and infrastructure planning to achieve costeffective development patterns, optimization of transit investments, and standards to minimize land consumption and servicing costs;
- f) improving accessibility for persons with disabilities and older persons by addressing land use barriers which restrict their full participation in society;
- g) ensuring that necessary infrastructure and public service facilities are or will be available to meet current and projected needs;
- h) promoting development and land use patterns that conserve biodiversity; and i) preparing for the regional and local impacts of a changing climate.

Specifically as it relates to community development in Settlement Areas, Section 1.1.3 states that:

"Planning authorities shall establish and implement minimum targets for intensification and redevelopment within built-up areas, based on local conditions. However, where provincial targets are established through provincial plans, the

provincial target shall represent the minimum target for affected areas. (Provincial Policy Statement 1.1.3.5)."

Section 1.5.1 stipulates that healthy, active communities should be promoted by:

- "a) planning public streets, spaces and facilities to be safe, meet the needs of pedestrians, foster social interaction and facilitate active transportation and community connectivity;
- c) providing opportunities for public access to shorelines."

Section 1.7.1 of the PPS further supports the goals of this CIP whereby long-term economic prosperity should be supported by:

- d) maintaining and, where possible, enhancing the vitality and viability of downtowns and mainstreets;
- e) encouraging a sense of place, by promoting well-designed built form and cultural planning, and by conserving features that help define character, including built heritage resources and cultural heritage landscapes;
- f) promoting the redevelopment of brownfield sites;

3.4 United Counties of Stormont, Dundas and Glengarry Official Plan

The Official Plan for the United Counties of Stormont, Dundas and Glengarry contains policies that allow the municipality to engage in the development of a Community Improvement Plan.

The following excerpts from the Official Plan relate to Community Improvement:

Beginning of excerpts - 8.12.5. - Community Improvement - Section 28

- 1. A Local municipality may, subject to the provisions of the Planning Act, carry out physical improvements within the community. In establishing a Community Improvement Area, consideration shall be given to the following matters:
 - The extent or deficiencies in public services, public service facilities or infrastructure;
 - Building stock, including municipal buildings, which do not meet a Local Municipality's Property Standards By-law;
 - c. The presence of vacant buildings/lands that could be developed, redeveloped or converted to another use:
 - d. The opportunity to expand the supply of housing;
 - e. The need to improve the streetscape or aesthetics of an area;
 - f. The presence of incompatible land uses; and
 - g. The presence of older industrial lands (e.g. brownfields) that exhibit deficiencies but provide opportunities for *redevelopment*.

2. All Settlement Areas including areas immediately adjacent shall be considered Community Improvement Areas. Outside of Urban Settlement Areas and Rural Settlement Areas, all existing industrial, commercial, institutional sites, extractive resource operations, salvage yards, public service facilities, waste disposal sites and County Road frontages shall be considered Community Improvement Areas. Additional Community Improvement Areas may be designated on the Land Use Schedules by amendment to this Plan. All Community Improvement Areas shall be eligible for the establishment of one or more Community Improvement Project Areas.

A Local municipality may implement measures for community improvement including, but not limited to:

- a. The designation of Community Improvement Project Areas by By-law and the preparation of Community Improvement Plans for one or more project areas.
- b. Scheduling community improvement projects in accordance with municipal budgets.
- c. Enforcement of the Property Standards By-law.
- d. Utilizing senior government funding programs and/or partnering or soliciting financial support or contributions in kind from the public or private sector.
- e. Supporting, through the development of land use and design criteria, proposals for conversion, infill, redevelopment or intensification of land or buildings.
- f. Pursuant to Section 28 (3) of the Planning Act, a Local municipality may acquire and clear land for the purposes of implementing a program of community improvement.
- g. Preparing appropriate policies and guidelines to direct streetscape improvements in residential, commercial and industrial areas.
- h. Providing and encouraging buffering techniques to reduce the impact of incompatible land uses using mechanisms such as site plan control and development permits.
- i. Considering the use of property tax or other financial incentives for the redevelopment of 'Brownfield', older industrial areas, commercial areas, or other areas considered suitable for redevelopment.
- j. Supporting Municipal Heritage Committee and heritage conservation initiatives as set out in the heritage policies of this Plan.
- k. Providing grants or loans to the registered owners or assessed owners of lands and buildings within a community improvement project area to pay for the whole or any part of the cost of rehabilitating such lands, or in undertaking other measures which conform to the community improvement plan.
- I. To reduce flooding in hazard or flood prone lands by encouraging the conservation authorities to develop and identify a two-zone concept for flood plain management in areas of historical development.

Also in 6.3.5 related to brownfield development:

Local Municipalities are encouraged and may provide for the reuse or redevelopment of brownfield sites by using any of a variety of tools including:

The preparation of community improvement plans under Section 28 of the Planning Act of which a component may be a program to issue grants or loans for rehabilitation;

End of excerpts

4. COMMUNITY IMPROVEMENT AREAS

Pursuant to Section 28 (2) of the *Planning Act,* R.S.O. 1999, as amended, By-Law 65-2015 was adopted by Council on December 14, 2015, amended on October 10, 2017, further amended on August 8, 2018 through By-law 39-2018, and again on October 22, 2020 through By-law 41-2020 designating the Community Improvement Project Areas described below (See Appendices 2 and 3).

4.1 Phase I: Urban Village Areas (Years 2015 - 2017)

Goal: To create and preserve a traditional "main street" where people can stroll, relax, participate in various activities and shop in a charming and secure atmosphere that is highlighted through its architecture and physical setting;

a) Alexandria

The Community Improvement Area for the downtown of Alexandria is situated along the main North-South corridor of SDG Highway 34 / Main Street, between Lochiel and St. George Streets, including the area of Mill Square.

Desired Role

A multi-functional street integrated into an important ground transportation network, Alexandria Main Street offers a wide array of products and professional services to North Glengarry residents, regional consumers and visitors while accentuating the importance of arts and culture.

Desired Image

Administrative and commercial centre, gateway and window to the township of North Glengarry, Alexandria Main Street presents itself as a grand commercial street that is diverse, attractive, clean and secure and inviting to both motorists and pedestrians with its public amenities, its dynamic appearance and its high quality signage.

b) Maxville Village

The Community Improvement Area for the Village of Maxville is situated along the main North-South corridor of County Road 20/Main Street, between County Road 22 and Grant Avenue.

Desired Role

A pleasant and friendly street in the heart of a quaint and vibrant neighbourhood offering a collection of specialized products and services to satisfy foremost the needs of Maxville's residents, as well as its visitors, and where one finds a variety of leisure activities and events that characterize the neighbourhood and its Celtic roots.

Desired Image

A traditional Main Street where people can stroll, relax, enjoy a variety of activities and leisure pursuits and shop in a charming village atmosphere that is highlighted through its physical setting, its architecture and its history.

4.2 Phase II: Rural Hamlets (Year 2018)

Goal: To sustain and embellish the properties that house, serve and employ the local rural population while preserving the built heritage of these settlement areas.

 Properties situated in the rural hamlets of Dalkeith, Glen Robertson, Dunvegan, Apple Hill, Glen Sandfield, Dominionville, Lochiel and Greenfield as designated under the Community Improvement Plan Project Areas for each hamlet.

4.3 Phase III: Commercial Fringe Areas, Industrial Zones, and Identified Buildings of Significant Heritage Interest (Years 2019 - 2026)

Goal: To beautify the commercial fringe areas that service the Township, to encourage the physical enhancement of the industrial park, and to preserve and restore residential and non-residential buildings that have been identified in the North Glengarry Heritage Register as being of important heritage significance to the region.

• All non-residential buildings, as well as buildings that have been identified on the North Glengarry Heritage Register as being of significant heritage interest. Priority will always be given to projects located in the Phase I and II zones, followed by commercial establishments. Applications from residential, institutional, industrial and agricultural establishments will be considered for funding as resources permit.

5. INCENTIVE PROGRAMS

The following Financial Incentive Programs are intended to promote and support the goals of the CIP and encourage long-term private sector actions to enhance and rehabilitate properties and stimulate development. Any property owner seeking to access the incentive measures may only do so contingent on meeting the necessary eligibility requirements under each program, as well as the general eligibility requirements indicated in Section 5.1 below.

An application for any financial incentive program contained within the CIP must include plans, estimates, contracts, reports and other details as required by the Township to satisfy the ACHC and Council.

Financial Incentive Program

- A. Planning and Design Grant Program
- B. Building Improvement and Infill Grant Program
- C. Commercial Signage, Civic Address Signage and Commercial Awning Grant Program
- D. Landscaping and Public Art Grant Program
- E. Building Permit and Planning Fee Grant Program
- F. Municipal Loan Program

5.1 GENERAL PROGRAM REQUIREMENTS AND ELIGIBILITY

All of the financial incentive programs contained within this Community Improvement Plan are subject to general program requirements, as well as to the individual requirements of each selected program.

The following general conditions guide the administrative implementation of the CIP:

To qualify for the CIP Financial Incentive Program, the project must be situated in one of the CIP areas identified in Section 4.0 above, and must meet a specific set of eligibility criteria, including, but not limited to:

- a) All proposed projects must result in some level of visible improvement or rehabilitation over the existing conditions and not simply represent a life cycle replacement.
- **b)** An application for the CIP Financial Incentive Program (grant and/or loan) must be consistent with the Official Plan and the goals and objectives of the Community Improvement Plan.

- c) Conformity with Municipal by-laws and Provincial regulations, as well as any other applicable law or regulation identified by the Township of North Glengarry.
- **d)** Properties under application must be in good standing with respect to the payment of property taxes, water and sewer, or any other municipal accounts receivable and must remain in good standing throughout the duration of the work.
- **e)** All outstanding property standards orders and/or building permits must be completed to the satisfaction of the Chief Building Officer.
- **f)** Applications received for properties in each CIP area shall be prioritized for funding, in part, according to the CIP areas Phase I, followed by Phase II and subsequently Phase III.
- g) In the Phase I and Phase II CIP areas, commercial and residential applications will be considered equally. Within the Phase III CIP areas, applications for commercial establishments will take precedence and will be followed by residential, institutional, industrial, and by agricultural establishments as resources permit.
- h) Where grant amounts requested exceed the Township's available budget for a given year, the Applicant may proceed with the CIP request with final approval conditional to the adoption of the municipal budget. Alternately, applicants may opt to defer the grant application to a subsequent year when funds are available.
- i) The Applicant is required to enter into an Agreement with the Township of North Glengarry that specifies the terms of the grant and/or loan.
- j) With the exception of the Planning and Design Grant Program described in Section 5.2 below, applications for any financial incentive program contained with the CIP must be submitted to, and approved by the Township of North Glengarry prior to the commencement of any works to which the financial incentive program will apply and prior to the application for a building permit. Works completed prior to approval by the Township are not eligible.
- Funding requests are calculated on quotes received excluding the HST.
- I) Costs in excess of the Agreement are the responsibility of the Owner/Applicant.
- **m)** Successful Applicants/properties may not reapply for the same grant/loan if they have achieved the maximum allowable grant/loan. Unsuccessful applicants may re-apply.

- **n)** Applicants must be building owners or tenants of the buildings within the designated CIP areas.
 - i. Applicants for the **CIP Grant Program** may be Tenants of a property with written authorization from the Owner.
 - ii. Applicants for the CIP Municipal Loan Program must be the Owner of the property.
- **o)** If the Applicant is not the Owner of the property, the Applicant must provide written consent from the Owner of the property authorizing the Applicant to apply to the CIP Financial Incentive Program.
- p) Applications will be received on an ongoing basis subject to the availability of funds, as approved by Council. The ACHC will meet on a regular basis to review the applications received, with their recommendations submitted to Council during a public meeting for a final decision.
- **q)** Eligible Applicants can apply for one or more of the incentive programs contained within this CIP; however, the total value of all grants and loans offered under the CIP Financial Incentive Program cannot exceed the value of the work completed.
- r) Stacking of grants is allowed. Funding provided through the CIP may be used in combination with other private, Provincial or Federal funding, provided the total value of all grants received does not exceed the total value of the work.
- s) Applicants may apply for both the grant and the loan programs; however, the loan program is only applicable to projects that include the Financial Incentive Program B (facade improvements or infill projects).
- t) An Owner/Tenant of a property may carry out the proposed work for any portion of a project, however, the Township will not grant funds for labour performed by the Owner/Tenant (e.g. Owner/Tenant performs their own work or is a contractor who contracts their business to perform the labour for any portion of the project).
- u) Grant payments for the Financial Incentive Programs will be allocated upon completion of the Program works, final inspection and approval and/or issuance of any required certificates, all to the satisfaction of the Township and as follows:
 - i. Program A (Planning & Design Grant) The grant is payable in two (2) equal installments, the first upon approval of the final design renderings and the second installment upon completion of the approved works.

- ii. Program B (Building Improvement and Infill Grant Program), Program C (Commercial Signage, Civic Address Signage and Commercial Awning Grant Program), Program D (Landscaping and Public Art Grant Program) The grant is payable upon completion of the works in each Program Phase, as set out in the Agreement and upon submission by the Applicant of proof of payment for the works performed, photographs of the completed work, and a site visit by the ACHCor their representative, to inspect the completed works.
- iii. Program E (Building Permit & Planning Fee Grant Program) The grant is payable upon completion of the final inspection by the Building Department for any works covered by the building permit fee

All grants require the approval of Council.

- v) For programs involving the granting back of fees, any municipal fees or taxes must be paid in full, and the eligible amount will be granted back to the applicant.
- w) The approval of a CIP Building Improvement & Infill Grant will expire if work is not completed within 18 months from the execution of the agreement between the Applicant and the Township of North Glengarry. Any request for an extension beyond this time period must be made in writing and is subject to the approval of the ACHC.
- x) If the Applicant is in default of any of the general or program specific requirements, or any other requirements of the Township of North Glengarry, the Township may delay, reduce or cancel the approved grant/loan and require repayment of the approved grant/loan.
- **y)** Grants are not to be a part of any third party agreement (e.g. between the owner/operator and subcontractor).
- z) Approved grants are allocated to a specific property and are not transferable to any other property; however, grants may be transferred to a new Owner/Tenant of an approved property by submitting a written request that is subject to approval by the Township of North Glengarry.
- **aa)** As the CIP progresses through its implementation, funding allowances may be changed from time to time. Once approved, funding allowances will **NOT** be retroactive.
- **bb)** The Township of North Glengarry reserves the right to discontinue any of the programs contained in this CIP at any time, but applicants with approved grants/loans will still receive said grant/loan, subject to meeting the general and program specific requirements.

cc) Photographs of the properties/buildings that receive a grant and/or loan may be used by the Township of North Glengarry for the purposes of monitoring and marketing the CIP and/or the municipality.

5.2 OVERVIEW OF FINANCIAL INCENTIVE PROGRAM

Program A - Planning and Design Grant Program

Program A - Plan	ning and Design Grant Program
Objective	Intended to offset the professional fees associated with preparing the
-	necessary plans and renderings that will illustrate the extent of the
	improvements subject to the application (e.g.: dimensions, materials,
	setbacks, etc.).
Grant Amount	The Township will provide a one-time grant of 50% up to a maximum of \$1,500
	toward the cost of preparing architectural and/or site plans for building facade
	improvements, infill projects, commercial signage, commercial awnings, landscaping
	improvements and public art.
Program	The grant is payable in two (2) equal installments, the first upon approval of
Specifics	the final design renderings and the second installment upon completion of
	the approved works.
	the approved works.
	Plans and renderings must be prepared by an Architect, Technologist, Urban
	Designer, Land Surveyor, Engineer or other professional qualified to produce
	detailed plans.
	detailed plans.
	Plans must illustrate the dimensions, materials, setbacks, foundations,
	implantation, or any other details that are relevant to the project. The ACHC
Fuerenles of	may request additional information or plan revisions, as necessary
Examples of	Professional fees associated with the preparation of architectural
Eligible Costs	renderings or a public art model that clearly illustrate the dimensions,
	materials, setbacks, foundations, implantation or any other details
	that are relevant to the project
Ineligible Costs	• HST

Program B - Building Improvement and Infill Grant Program

Objective

Intended to encourage property owners to implement aesthetic improvements to their building facades by providing financial assistance toward the restoration, renovation and improvement of facades that are visible from the street, in order to augment the attractiveness of the building and stimulate revitalization.

The purpose is also to encourage targeted infill projects that aesthetically harmonize with neighbouring buildings and reflect the existing architectural characteristics found along streetscape.

Grant Amount

The Township will provide a matching grant of 50% up to:

- 1. A maximum of \$5,000 toward the cost of facade improvements to the principal facade that is visible from the street.
- 2. A maximum of \$2,500 for a secondary facade visible from the street, to a total maximum Building Improvement Grant of \$7,500.
- 3. A maximum of \$5,000 toward the cost of an infill project.

Program Specifics

The grant is available to both building owners and tenants, with written consent from the owner; however, no grant can be issued to two separate parties for the same project.

An Owner/Tenant of a property may carry out the proposed work for any portion of a project, however, the Township will not grant funds for labour performed by the Owner/Tenant (e.g. Owner/Tenant performs their own work or is a contractor who contracts their business to perform the labour for any portion of the project).

The project must respect the Design Guidelines in Section 6.0 of this document.

Eligible facades include both the front facade and lateral facades that face a street, or a public park or public gathering space. Rear facade improvement is excluded except in the case where the rear of the property is facing a street, or public park or public gathering space.

The work must be completed within 18 months of the date of the Agreement, or a written request for an extension must be submitted to the ACHC.

The grant is payable upon completion of the works in Program B, as set out in the Agreement and upon submission by the Applicant of proof of payment for the works performed, photographs of the completed work, and a site visit by the ACHC, or their representative, to inspect the completed works.

Examples of Eligible Costs

- Costs associated with materials and third-party labour.
- Repairs and restoration of existing facades and original architectural elements such as facing material, doors, windows, cornices, porches and verandas.
- Painting of original woodwork and non-clay brick.
- Repairs and maintenance of non-authentic architectural elements such as cleaning and re-pointing masonry.
- Infill projects that comprise of an architectural typology found on Main Street.

Ineligible Costs

HST

Program C - Commercial Signage, Civic Address Signage and Commercial Awning Grant Program

Objective

Intended to assist Applicants with the replacement and updating of existing signage, and to encourage the replacement or addition of awnings, with or without commercial lettering. Commercial signage must be representative of the business' activities.

The purpose is also to improve the visibility of civic number signs, in order to encourage a consistent aesthetic that reflects the desired image and ensures public safety.

Grant Amount

C1 - Signage

With a minimum eligible project cost of \$750, the Township will provide a matching grant of 50%, up to a maximum of \$2,000, for the following projects:

- Removal of inappropriate, older or obsolete signs
- Installation of commercial signs in conformity with the design guidelines
- Lighting improvement associated with the signage

C2 - Commercial awning

The Township will provide a matching grant of 50% up to a maximum of \$2,500 for the installation of a commercial awning in conformity with the design guidelines.

C3 - Civic Address

The Township will provide a maximum of two (2) Civic Address plaques selected among the four (4) pre-approved designs as per Appendix 4. Notwithstanding, the property owner may purchase additional civic address signs at their own expense.

Program Specifics

The grant is available to both building owners and tenants, with written consent of the owner; however, no grant can be issued to two separate parties for the same project.

The project must respect the Design Guidelines stipulated in Section 6.0 below.

The extent of the grant will be outlined in the Agreement between the Township of North Glengarry and the Applicant.

Where applicable, projects may be subject to an encroachment permit from the Township.

An Owner/Tenant of a property may carry out the proposed work for any

portion of a project, however, the Township will not grant funds for labour performed by the Owner/Tenant (e.g. Owner/Tenant performs their own work or is a contractor who contracts their business to perform the labour for any portion of the project).

The grant is available initially as a onetime grant for a property; however a grant may be provided for a subsequent replacement sign by a new owner/tenant, at 50% up to a maximum of \$1000.

- a) Works must be completed within six (6) months of the approved Agreement. Any request for an extension beyond six (6) months must be made in writing and is subject to the approval of the ACHC; unless
- b) Works approved under this Program are performed in conjunction with works approved under the Building Improvement and Infill Grant Program then works must be completed within 18 months of the date of the Agreement, or a written request for an extension must be submitted to the ACHC.

The grant is payable upon completion of the works in Program C, as set out in the Agreement and upon submission by the Applicant of proof of payment for the works performed, photographs of the completed work, and a site visit by the ACHC, or their representative, to inspect the completed works.

Examples of Eligible Costs

- Costs associated with the production and installation of signage.
- The installation of decorative goose neck or sconce lighting.
- The removal of abandoned or obsolete signs.

Ineligible Costs

HST

Program D - Landscaping and Public Art Grant Program

Objective

Landscaping - Intended to provide assistance for the upgrading of the property, including green, infiltrative parking areas (no asphalt, concrete or similar type products), planting of trees visible from the street and other landscaping features between the building facade and municipal property with a goal to improving aesthetics. This program is also intended for the beautification of vacant storefront windows.

Public Art - The purpose is also to promote North Glengarry as a destination for arts and culture by encouraging the installation of visible public art (exterior public art such as Blue Plaques, historical or representative murals) on interior public art such as stained-glass windows visible from the municipal or public property) on private property in order to embellish and animate the streetscape. The addition of visible, public artwork to a property must promote local culture and heritage.

Grant Amount

A grant of 50% up to a maximum of \$2,000 is available for the following:

- 1. Improving the landscaping between the private property and the municipal infrastructure.
- 2. Improving and greening the parking areas visible from the street.

A grant of 50% up to a maximum of \$1,000 is available for the installation of public art or window displays in vacant storefronts visible from the street.

A grant of 100% up to a maximum of \$1,000 is available for the installation of a Blue Plaque that meets the requirement of that program. Blue Plaques are funded through the Township's budgetary process at the discretion of Council.

Program Specifics

The grant is available to both property owners and tenants, with written consent from the owner.

Repaving of private parking areas is subject to the submission of a landscaping plan that provides for the addition of a low-lying hedge surrounding the parking area and/or the addition of landscaped and treed medians.

Public art projects shall be non-commercial and non-political in content, and are subject to a legal agreement with the Township, or subject to the conditions of the Blue Plaque Program, or historical plaque program. The addition of visible, public artwork to a property must promote local culture and heritage.

For exterior public art, works must be completed within 12 months of the approved Agreement, or a written request for an extension must be submitted to the ACHC.

For window displays in vacant storefronts visible from the street, works must be completed within six (6) months of the signed Agreement, or a written request for an extension must be submitted to the ACHC.

The grant is payable upon completion of the works in Program D, as set out in the Agreement and upon submission by the Applicant of proof of payment for the works performed, photographs of the completed work, and a site visit by the CIP ACHC, or their representative, to inspect the completed works.

Examples of Eligible Costs

- Costs associated with material and labour.
- Creation of approved sidewalk terraces, excluding furnishings.
- Hard landscape improvements such as flower boxes.
- Tree or hedge planting within specific parameters (species, planting specifications).
- The addition of greenery to parking lots.
- Stained glass windows which should be an accompaniment to Program B.
- Painting of an outdoor public mural, subject to municipal approval.

Ineligible Costs

HST

Program E - Building Permit & Planning Fee Grant Program

Objective

Intended to offset the costs associated with the applicable building permit and planning fees for minor variances relating to encroachments into the front and secondary-front setbacks only.

Grant Amount

The Township will provide a grant equal to 100% of the eligible building permit fees to a maximum of \$750.

The Township will provide a grant equal to 100% of the minor variance fee as approved under the Township's User Fees and Charges By-law for an encroachment into a front or secondary front setback.

Program Specifics

A property owner or a tenant, with written consent from the owner, is eligible for this program.

This grant applies only to fees that are related to projects approved in other grant programs within this Community Improvement Plan.

This is a one-time grant to the applicant and represents an amount equivalent to the fees outlined in the Tariff and Fees By-law of the Township of North Glengarry.

All fees are to be paid at the time of application for approvals, with the grant payable upon completion of the final inspection by the Building Department for any works covered by the building permit fee

This grant is transferable to a new owner/tenant, provided the new owner/tenant enters into an agreement with the Township.

Examples of Eligible Costs

- Building permit fees for eligible works.
- Minor variance fees for the encroachment of a porch into the front setback.

Ineligible Costs

HST

Program F - CIP Municipal Loan Program

Objective

Intended to provide an interest-free loan to property owners to help finance the restoration, repair or renovation of the facade of a building that faces a street, park or public gathering space, or the construction of an infill project.

Grant Amount

The Township will provide an interest-free loan up to a maximum of \$10,000 (minimum loan of \$2,000), amortized in equal payments over a five-year period subject to the review and recommendation of the ACHC.

Program Specifics

Only the Owner of a property may apply for the CIP Municipal Loan Program.

This loan applies only to eligible projects that are receiving grant funding under Grant Program B (Building Improvement and Infill Grant Programs). The work must be completed within 18 months of the date of the Agreement, or a written request for an extension must be submitted to the ACHC.

An Owner of a property may conduct the proposed work themselves, however, the Township will not grant funding for labour by the Owner. Applications will be accepted as per Section 7.2, however, the availability of loans cannot be guaranteed.

Where the property is sold, or interest in the property is transferred to another entity within the 5-year interest-free loan repayment period, the remaining principal of the loan is immediately repayable to the Township based on the approved loan repayment agreement signed by both the Township and the Applicant.

Examples of Eligible Costs

This program requires approval from Council.

- Costs associated with materials and labour.
- Repairs and restoration of existing facades and original architectural elements such as facing material, doors, windows, cornices, porches and verandas.
- Infill projects that are comprised of an architectural typology found on Main Street.

6. DESIGN GUIDELINES

Throughout the various consultations with members of the North Glengarry community, one of the underlying desires was the need for consistent and clear design guidelines - guidelines that assist property owners and help to preserve and highlight built heritage, but that also allow for a certain degree of flexibility and creativity.

The following design guidelines will assist applicants with their restoration or improvement projects as they relate to signage, commercial awnings, facade renovations, infill projects, landscaping and public art, and serve as an overview of what the ACHC will be evaluating during their analysis of each CIP proposal.

6.1 Design Guidelines Goal & Objectives

Goal: The Design Guidelines aim to assist property owners and stakeholders with their initiatives to improve the physical environment of the downtown cores, the commercial zones situated within the rural hamlets and the commercial fringe areas, and to preserve and restore buildings of significant heritage interest that contribute to the enhancement of the community.

Objectives:

- 1) To preserve the special character of Main Street, and its "village" character in particular.
- 2) To protect and enhance the buildings and ensembles of architectural, historic, or heritage interest together with typical architectural elements.
- 3) To preserve and enhance the visual unity of the streetscape.
- 4) To favour architectural design quality for restorations, renovations and repairs to existing buildings and for new infill buildings.
- 5) To improve the appeal and attractiveness of commercial signage.
- 6) To encourage the creation of convivial, animated outdoor spaces conducive to leisure and entertainment.

6.2 SIGNAGE GUIDELINES

Signage and lighting play a significant role in the overall quality and character of a commercial area and are an important element in improving the facade of a building. Signage must be representative of the business' activities. Signage and integrated lighting can make a positive

contribution to the safety and security of pedestrians while helping to identify the location of a business and attract clientele.

a) Quantity

- i) Other than in the case of agricultural properties, apart from a sign that identifies civic addresses, signage shall be limited in number. A maximum of two signs is permitted per commercial enterprise and is limited to a combination of two (2) of the following: one (1) wall sign, one (1) sign attached to a wall bracket so that it projects perpendicular to the building, or a sign on an awning. Independent stand-alone signage will be permitted for agricultural properties with a farm-gate or commercial operation subject to the approval of the ACHC.
- ii) Signage shall only be permitted for businesses with an independent direct entrance from the outdoors. Upper-floor businesses shall not be permitted a separate exterior sign.



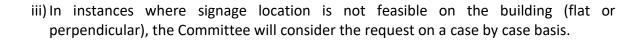
With the exception of signs on awnings, only permanent signs that are constructed of rigid, durable, quality material are permitted.

Source: C. Baird, Archite SANZO

c) Lighting

Signage shall be externally lit through the use of gooseneck or sconce lighting, or other similarly shielded light source, attached to the building. No backlit or light box signage is permitted.

- i) Lighting shall be designed to prevent or limit light scatter or pollution.
- ii) The use of LED or other energy saving lighting is encouraged.
- perpendicular), the Committee will consider the request on a case by case basis.



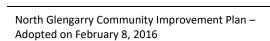
d) Installation

Signs are limited to wall signs, signs hanging perpendicularly from a bracket attached to the wall of a building, or signs on awnings.

> i) Signs on posts are prohibited within the areas designated in Section 4.1 (Urban Village Areas) above.



boucherie 5 A N Z O



- ii) All commercial signage shall be installed at the ground-floor level. For buildings that
 - are two-storeys or greater in height, signage shall be installed below the windows of the second storey.
- iii) In multi-tenant buildings, signs attached to the same building shall be located at a similar height.
- iv) Signs shall not cover any decorative, architectural and/or heritage features on a building.



Manulife Building, Alexandria

v) Signs shall be installed in accordance with the applicable Township and United Counties of SD&G By-laws.

e) Type

- i) Representational and iconic images are encouraged to supplement conventional textual signs to help establish a special character.
- ii) Signs comprised of detached letters affixed to the wall are encouraged.

f) Dimensions:

- i) The dimensions of a sign shall be limited to the following:
 - a) The maximum area of a **sign affixed flat on a wall** is 10% of the area of the facade that corresponds to the location occupied by the establishment, up to a maximum of 18.6 square metres (200 square feet). This area is measured on the elevation of the building as seen from the property line.
 - b) The maximum area of a sign attached to a wall bracket so that it **projects perpendicular to the building** is 0.56 square metres (6.0 square feet)
 - c) The maximum area of a sign printed on an awning is 1.5 square metres (16.1 square feet)
- ii) In the case of irregularly shaped signs or signs made up of detached letters, or of several elements, the area which shall be considered is that of the smallest rectangle within which the entire sign can fit.

6.2.1 Special Provisions Applicable to Signage in Maxville

A Celtic theme shall be favoured in the imagery and design of commercial signage, directional signs and civic address signs in the area defined in Section 4.1 b) above, as Maxville Village.



Example of signage

6.3 COMMERCIAL AWNINGS GUIDELINES

Commercial awnings can enhance a facade and provide a decorative and historic touch to a storefront while improving the overall appearance and character of a pedestrian-oriented shopping area. Awnings also provide comfort for pedestrians by acting as protective canopies from the weather while advertising the presence of a building or store.

a) Material

i) No rigid permanent canopies shall be permitted under Program C. Rigid awnings can be funded under the maximum amount allowable under Program B.

b) Installation

 i) Awnings are limited to retractable canopies, affixed to a building, to balance weather protection with daylight penetration and night-time storefront transparency. Retractable awnings also allow the covering to be open and closed according to the weather.



Example of awnings in Alexandria

- ii) Awnings shall be installed only on the ground floor over shop windows or doorways.
- iii) Awnings shall not consume the full length of a facade.
- iv) Awnings shall be installed at a consistent height and projection in order to harmonize their effect on the streetscape.
- v) Awnings must be affixed to the building and suspended without stations, legs, or supports.
- vi) The minimum permitted height of the lowest point of the awning is 2.35 metres (7.7 feet) and the awning shall be installed so as not to interfere with pedestrian traffic.
- vii) Awnings shall not cover decorative, architectural and/or heritage features of a building.
- viii) Awnings must comply with the Ontario Building Code and may be subject to an Encroachment Permit from the North Glengarry Public Works Department.

c) Design

- i) The awning should be sober in design and colour.
- ii) Any commercial signage printed on an awning is subject to the provisions of Section 6.2 (Signage Guidelines)

6.4 FACADE RESTORATION, RENOVATION AND IMPROVEMENT

High quality building design is a vital component of attractive streetscapes and the facade of a building is the most significant aspect from a design standpoint. The importance of a community's architectural heritage and unique physical character play an increasingly important role in helping to create energy and economic vitality.

a) Repairs and/or Restoration of Original Architectural Elements

- Repairs and/or restoration of the original architectural elements, such as facing materials, doors, windows, cornices, parapets, keystones, balconies and verandas shall be favoured.
- ii) Where possible, the components of the original facade and materials shall be repaired rather than replaced.



- iii) If the replacement of materials is necessary, original components of the facade shall be replicated with like materials, or, if necessary, substituted with approved engineered wood or cement board that are similar in colour, texture, dimension, proportion and design.
- iv) If original architectural elements are concealed, the removal of the concealing materials and the restoration of the original elements are encouraged.
- v) Painting of original woodwork, stucco and non-clay brick is eligible.
- vi) Colour palette shall be sober and uniform and reflect the typical heritage colours traditionally found in the area.
- vii) Maximizing the transparency of storefront windows is encouraged.

b) Repairs, Improvement and Maintenance of Non-Authentic Architectural Elements

 Repairs, improvements and maintenance of non-authentic architectural elements are eligible.



- ii) Installation of architectural LED or other energy saving lighting or the repair of existing architectural lighting features on the facade of a building visible from municipal property is encouraged, provided the lighting is designed to prevent light scattering or visual pollution.
- iii) Maximizing the transparency of storefront windows is encouraged.
- iv) Colour palette shall be sober and uniform and reflect the typical heritage colours traditionally found in the area.
- v) The addition of non-authentic and inappropriate detailing shall not be funded.

6.5 LANDSCAPING AND PUBLIC ART GUIDELINES

Landscaping and culture-based initiatives, such as public art, are essential to revitalization programs and are an innovative approach to sustainable development. Public art beautifies an area and helps to ensure that a community's surroundings reflect who they are and how they live, while landscaping features help to embellish the streetscape and create a vibrant and healthy environment.

a) Landscaping

- i) The planting of trees on private property should be encouraged within the following parameters:
 - a) Trees shall be planted with sufficient space to allow for root expansion and in accordance with the specifications provided by the Township of North Glengarry.
 - b) Trees shall be planted in accordance with the provisions stipulated by Hydro One.



Source: Google Images, Dec 2015

- ii) The planting of hedges to delineate private property from the public-right-of-way is encouraged, but shall not conflict with pedestrian-oriented street activity.
- iii) In order to improve the private parking areas, parking lot project shall include a typical surrounding low-lying hedge and/or green medians.

b) Hard Landscape

The addition of seasonal commercial terraces in the front setback, where possible, is encouraged.

- Commercial terraces shall be installed entirely on private property unless an encroachment permit has been obtained from the Township of North Glengarry.
- ii) Appropriate heritage style materials (ex:



wrought iron, wood) shall be used to define and embellish the outdoor space (ex: terrace railings, flower boxes).

c) Public Art

The addition of visible, public artwork to a property must promote local culture and heritage, and improve aesthetics.

 Public art, such as murals and stained glass, shall have a communal appeal and should clearly demonstrate a positive contribution to the community and to the surrounding environment.



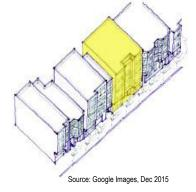
- ii) Public art shall be non-commercial and non-political in content.
- iii) Public art shall be installed entirely on private property unless an encroachment permit has been obtained from the Township of North Glengarry.
- iv) Public art, such as the Blue Plaques and heritage plaque program, may be subject to a legal agreement with the municipality.

6.6 INFILL PROJECTS

Within an established area, the character of the neighbourhood has been forged through the evolution of the built environment and streetscape elements. Undeveloped sites have the potential to strengthen and improve the existing character, while encouraging growth through well-designed developments. Infill projects must be given careful consideration so that they enhance the existing streetscape and complement the existing buildings.

a) Design

- The architectural treatment of the building shall evoke the architectural characteristics of the building typology found on Main Street (roof type, porches, alignment of openings).
- ii) The architectural treatment of the building shall evoke the architectural characteristics of the building typology found on Main Street (roof type, porches, alignment of openings).



iii) New buildings shall be scaled to existing adjacent structures and existing setbacks and building heights should be respected.

- iv) Facing materials shall be selected from the variety of traditional heritage cladding materials found within the existing neighbourhood.
- v) To be sympathetic to the existing neighbourhood character, the relationship of the storefront with the upper facade must be maintained or improved with respect to compositional strategies: vertical alignment of openings, maintenance of symmetry, difference of materials between floors, presence of horizontal signage, etc.

7. IMPLEMENTATION

7.1 APPROVALS COMMITTEE COMPOSITION

The ACHC for the North Glengarry CIP is to be comprised at minimum of the following:

- CAO/Clerk, Township of North Glengarry, or Deputy-Clerk
- Chief Building Official, Township of North Glengarry, or their designate
- Economic Development Officer, Township of North Glengarry or their designate
- Two (2) members of Council
- One (1) representative of the Alexandria and District Chamber of Commerce, or their designate
- One (1) representative of the Maxville and District Chamber of Commerce, or their designate
- Two (2) to four (4) members at large from the community.

The ACHC will be coordinated by the Economic Development Officer or their designate, whose mandate is to manage the implementation of the CIP and coordinate the activities of the ACHC

7.2 APPLICATION INTAKE PROCESS



All applications will be accepted, evaluated and determined on a "first-come first-served" basis, with Phase I and Phase II projects taking precedence over those of Phase III. All funds committed

in any one (1) year (based on calendar years) will be assumed to be drawn from the annual funding limit for the CIP as a whole during the year of approval for funding, even where funds are disbursed in the following calendar year. Applications are encouraged for projects that are eligible for funding under more than one program.

In spite of the latter, Council reserves the right to limit access to funding from multiple programs if, in its determination, there is a degree of overlap of funding that is not an appropriate use of scarce resources or the value of the individual project funding is deemed to unduly limit the availability of community improvement funding to other projects in the municipality.

Application intake will take place on a rolling, open-ended basis without deadline, over the five (5) year plan period to help facilitate development intentions on the part of property owners in a timely fashion. The ACHC will meet regularly and will forward recommendations to Council via a staff report. Council will make the final decision on all applications. The approvals process may take up to an estimated period of three (3) months.

- a) Prior to submitting an application applicants are required to have a pre-application consultation meeting with Township staff to evaluate the project's eligibility to access the financial programs. At this meeting, the Applicant should present the details of the work to be completed, an estimate of the associated costs, a timeline for completion of the work(s), and any preliminary renderings that illustrate the details of the project.
- **b)** Applicants are required to complete the application form.
- c) Applicants are required to submit supporting documentation such as the specifications of the proposed project, including plans, drawings, samples for colour and texture, photographs of the existing building, any historical photos or drawings, and any other relevant documentation. A business plan may be a requirement of the ACHC.
- **d)** A minimum of **two (2) estimates** of the requested work is required. Personal labour is not an eligible cost under this program (refer to Section 5.1).
- **e)** Applicants are required to obtain all the necessary building, encroachment and/or work permits.
- f) Applications may be circulated to any internal municipal departments for review and comment.
- g) If the application meets all the relevant criteria, the ACHC will recommend approval of the application to Council.

- **h)** Final decisions on applications and allocation of funds shall be made by Council. Requests for extensions shall be decided by the ACHC.
- i) Upon approval by Council, the applicant will be required to sign a site specific Agreement with the Township of North Glengarry.
 - a. The Council for the Township of North Glengarry will approve or refuse any incentive or combination of incentives that fall under the North Glengarry Community Improvement Plan Program.
 - b. The SDG Regional Incentives Approvals Committee will approve or refuse any incentive or combination of incentives that fall under the SDG Regional Incentives Program.
- j) Upon completion of the works, as set out in the Agreement, and upon payment by the Applicant for the works performed, the Applicant must submit proof of payment to the Township along with photographs of the completed work.
- **k)** The ACHC, or their delegate, will review the proof of payment and photos and conduct a site visit to inspect the completed work(s).
- I) If the ACHC or their delegate is satisfied with the completed work(s) as outlined in the Agreement, a cheque requisition will be submitted as set out in the Agreement.
- **m)** Facade restoration, renovation and improvement projects shall be completed within 18 months of the date of the Agreement or the Agreement shall be rendered null and void.
- n) Landscaping and public art projects shall be completed within the approved time limits (refer to Section 5.2 D) as stated in the Agreement or the Agreement shall be rendered null and void.
- o) Commercial signage, civic address signage and commercial awning projects shall be completed within the approved time limits (refer to Section 5.2 C) as stated in the Agreement or the Agreement shall be rendered null and void.

8. MARKETING TOOLS

The marketing of the CIP programs should be a comprehensive multi-media campaign to inform, educate, sensitize and advertise the Community Improvement Plan and its success stories. The following tools are recommended to implement the marketing strategy:

- **a)** A brochure outlining the financial incentive programs available and the general program requirements;
- **b)** Enhancement of the municipal website via the addition of a direct access to CIP information via the home page;
- c) Media releases and profiles of successful projects to local and outside media (ex: The Glengarry News, Facebook, The Review, Tax Newsletter, etc.);
- **d)** Periodic presentations to target audiences (ex: Chambers of Commerce, Town Hall meetings, Council meetings) regarding the CIP success stories and available incentives;
- e) Posters/signage installed on properties benefitting from the CIP financial incentive programs;
- **f)** Letters targeting new property and/or business owners in the designated CIP areas.

9. MONITORING PROGRAM

The Community Improvement Plan is intended to provide a proactive approach to the enhancement and renewal of properties within the Township of North Glengarry. It represents an opportunity for employment retention and creation, private investment, increased tax assessment and physical beautification.

The program will be monitored for effectiveness on an annual basis and a detailed review will be undertaken in Year 5 to determine whether each program has met the goals of the North Glengarry Community Improvement Plan. The overall CIP will be monitored both qualitatively and quantitatively through the following indicators:

- a) Approved applications;
- **b)** Refused applications, including the reasons for refusal;
- c) Augmentation in municipal property tax;
- **d)** Increase in property values, using a baseline to compare the growth in property assessment;
- e) Growth in land/property development using a baseline vacant land/premises inventory;
- f) Monitoring the visual appearance of the community;
- g) Compiling participant comments;
- h) Ongoing consultation with the broader community through continued town hall meetings.

10. AMENDMENTS TO THE COMMUNITY IMPROVEMENT PLAN

As the Township of North Glengarry reviews the programs and activities relating to the Community Improvement Plan to determine its effectiveness and relevance, the CIP may be refined to better meet the goals and objectives outlined.

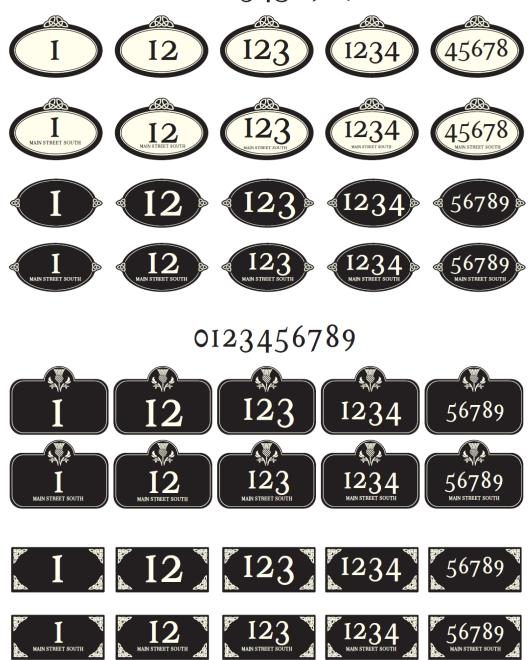
CIP programs may be activated, discontinued, reduced or altered at any time without an amendment to the plan; however, changes to the provisions of this CIP which are considered to represent a material change that necessitates a formal amendment to the CIP in accordance with Section 28 of the *Planning Act* include the following:

- 1. Changes to the boundaries of the geographic areas subject to the CIP;
- 2. The addition of new programs of financial assistance not currently offered in this CIP;
- 3. An extension to the approved 5-year term of the CIP;
- 4. A significant increase in the maximum amount of financial assistance offered as part of the guidelines for funding contained in this plan;
- 5. A significant change in the eligibility criteria to access financial support under this CIP.

Minor changes or the discontinuation of programs will be provided to the Ministry of Municipal Affairs for information purposes only.

APPENDIX 1: CIVIC ADDRESS SIGNAGE

0123456789



APPENDIX 2: GLOSSARY OF TERMS

Agreement: Terms, duration, conditions and default provisions of the grant/loan program between the property owner and the Township of North Glengarry

Applicant: The registered owner, assessed owner or tenants of lands and buildings within the Community Improvement Project Area and any person to whom such an owner or tenant has assigned the right to receive a grant of loan

Brownfield Site: Undeveloped or previously developed properties that may be contaminated. They are usually, but not exclusively, former industrial or commercial properties that may be underutilized, derelict or vacant (Provincial Policy Statement 2014)

Building Permits: Issued by the local body responsible for enforcing Ontario's Building Code and are required for the construction, renovation, demolition and certain changes of use of buildings

Community Improvement: The planning or replanning, design or redesign, resubdivision, clearance, development or redevelopment, construction, reconstruction and rehabilitation, improvement or energy efficiency, or any of them, of a community improvement project area, and the provision of such residential, commercial, industrial, public, recreational, institutional, religious, charitable or other uses, buildings, structures, works, improvements or facilities, or spaces therefore, as may be appropriate or necessary

Community Improvement Plan (CIP): A plan for the community improvement of a community improvement project area

Community Improvement Project Area (CIPA): A municipality or an area within a municipality, the community improvement of which in the opinion of the council is desirable because of age, dilapidation, overcrowding, faulty arrangement, unsuitability of buildings or for any other environmental, social, or community economic development reason

Education Portion: Taxes arising from that element of the total tax rate set annually, which is collected by the Township of North Glengarry on behalf of the local school boards

Eligible Costs: The cost as detailed under each financial incentive program in Section 5 of this CIP. These include all capital cost categories for which the Owner is entitled to Program Assistance for the Township, as may be approved and may be provided for in the CIP and further specified in any Agreement that may be required to execute funding. Eligible costs do not equate to the maximum levels of financial assistance under individual programs

Encroachment: Any object or material, including a building, structure, sign, apparatus, equipment, facility, fence, hedge, earth or rock, which is wholly or partly upon municipal property

Final Completion (i.e. project completion): The conclusion of proposed building/construction/landscaping or public art work in its entirety, as well as subsequent final payments on all aspects of the project for which proof of payment may be provided by the applicant to the Township of North Glengarry

Infill Projects: New development that is sited on vacant or undeveloped land within an existing community, and that is enclosed by other types of development (Sustainable Cities Institute)

LED (Light-emitting diode): A semi-conductor device that emits light when a voltage is applied across it. The colour of the light depends on the semiconductor material used

MPAC: Municipal Property Assessment Corporation

Municipal Portion: Taxes arising from that element of the total tax rate, set annually, which supports expenditures by the Township of North Glengarry

Municipal Property: Common and public property including a highway, roadway or portion of common and public property under the ownership, control or authority of the Township of North Glengarry and includes any street, lane, road allowance, bridge, trestle, viaduct or structure that forms part of property or lands inclusive and all area between the lateral boundaries of lands owned or under control or authority of the Township of North Glengarry and includes the space from the ground to the sky within the lateral boundary of any highway or property

Owner (Property Owner): The registered Owner of the Lands and includes any successors, assignees, agents, partners and any affiliated corporation. Financial assistance through tax-based funding is provided to the registered Owner of the property irrespective of any assignment of those funds to another party by the Owner under separate agreement between the Owner and a third party

Tenant: A person who occupies land or property rented from an owner

TIG: Tax Increment Grant as provided for under Section 28(7) of the Ontario Planning Act

Township: The Corporation of the Township of North Glengarry

APPENDIX 3: RE-IMAGINING MAIN STREET SUMMARY REPORTS



Town Hall: Re-Imagining Main Street Alexandria

June 23, 2015



Re-Imagining Main Street Alexandria - Township of North Glengarry

Table of Contents

1.	Introduction	3
	Exploring our past for a better tomorrow	3
2.	Elements that Forge Identity	4
	Observations based upon analysis of "Then" Photos Comparative observations between the "Past and Present	4 7
3.	Re-Imagining Main Street Alexandria	11
4	Conclusion	16

Exploring our past for a better tomorrow

The image of any municipality, downtown, or commercial street is the result of an evolution that defines its characteristics and its uniqueness. The various elements that comprise the image of a street or district influence the perception of its users and passers-by. These unique characteristics leave residents, consumers and visitors with impressions that can attract, seduce, leave them indifferent, or even repel them.

We are attracted by the distinctiveness of towns that are traversed by a river, are nestled in a valley, or crossed by a patchwork of streets bordered by picturesque architecture. We appreciate the welcoming nature of a commercial street where the signage and window displays create a special ambiance that is complemented by the appeal of its architecture. Similarly, the presence of vegetation and eye-catching street furniture that favours strolling, shopping and relaxing are desired elements. However, the image of an area can be easily compromised by neglect or the loss of identifying characteristics that provide the area with its uniqueness.

Embarking on a revitalisation process causes us to reflect on the image that the community projects and the measures that should be undertaken to reinforce, enhance or even modify the area, with the goal of improving the quality of life of residents, piquing the curiosity and interest of visitors and encouraging the establishment of businesses that subscribe to the vision of development.

Promoting the elements that distinguish downtown Alexandria from other surrounding communities was the focal point of the *Re-Imagining Main Street Alexandria* public consultation. *Re-Imagining Main Street Alexandria*, will provide the foundation for a common vision that will ensure that the planning of physical improvements are largely supported by the community.

Report on the Town Hall: Re-Imagining Main Street Alexandria

What features typify the image of downtown Alexandria? What are the elements that should be conserved or highlighted? What are the means that should be undertaken to reinforce the characteristics of Main Street?

As part of the revitalization process of Alexandria Main Street, the Township of North Glengarry invited the general population to a Re-Imagining Main Street special Town Hall meeting on





Re-Imagining Main Street used historic and current photographs to provide an overview of the history and physical evolution of the commercial core (see Annex 1). More than sixty participants were guided through an analysis of the downtown environment and the elements that give Main Street Alexandria its distinctive charm and flavour. They then broke into working groups to brainstorm assigned questions pertaining to how they

would re-imagine Main Street in the future.

Re-Imagining Main Street Alexandria - Township of North Glengarry

Elements that forge identity

The following themes were used in the collective analysis of Main Street Alexandria. These themes were specifically chosen as they represent the elements that forge the identity and image of any milieu, such as a downtown or a main street.



Human Environment:

The "human environment" is defined as the relationship of people with their environment, including the physical, biological, cultural, social and economic factors of a given area.

Natural Environment

The « natural environment » is an environment that is not influenced by people. It refers to all living and non-living things that are naturally on earth."

Built Environment

The "built environment" is defined as the human-made space in which people live, work and recreate on a day-to-day basis. iii

Observations Based Upon Analysis of "Then" Photographs

Human Environment

 Main Street was the primary retail and service centre of the community, but it also served as the official gathering place for a variety of celebrations, special events and processions.



 Mill Pond was an important element not only as a source of potable water, but as a community recreational venue for activities such as swimming, canoeing and fishing.

Re-Imagining Main Street Alexandria - Township of North Glengarry

Natural Environment

- The Town of Alexandria was surrounded by extensive agricultural lands.
- The flora, fauna and hydrographic system were prime features of the rural landscape.
- Mill Pond was a vital body of water in the heart of downtown, with Main Street developing adjacent to it and to the Priest's Mill.



Built Environment

 The Canadian Atlantic Railway played a large role in the industrial development of Alexandria. These industries contributed to economic growth, the creation of employment, the expansion of the population and to the reinforcement of downtown Main Street as a commercial hub.



- The streetscape of Main Street at beginning of the 20th Century was typically comprised of two and three story buildings constructed right up to the sidewalk with a commercial use on the ground floor.
- Signage, which was oriented toward the pedestrian, was discretely affixed to the wall
 or painted behind the shop windows and was occasionally hung perpendicular to the
 commercial facade.
- On-street parking of horse-drawn carriages, and later vehicles, was permitted on both sides of the street.
- Decorative elements such as flag posts and town clocks livened the aesthetic of the street.
- The electrical poles had a strong visual presence, particularly given their placement in the public right-of-way.

Re-Imagining Main Street Alexandria - Township of North Glengarry

 The sidewalks along certain segments of Main Street appeared wider at the turn of last century.

Buildings and Architecture

- Buildings were constructed primarily of red brick, though wood clapboard and, to a lesserextent, stone could also be found at the turn of the last century.
- Roofs tended to be flat, though there was the occasional, more modest gabled-roof structure along Main Street that likely pre-dated many of the other constructions.



- Front porches and second-floor balconies extended the buildings into the public domain and enlivened the street.
- Windows were typically symmetrical and either rectangular or arched. The openings were generally taller than they were wide and tended to open guillotine-style.
- Shop windows were large and principal facades often adorned with commercial awnings to shade the displays and to provide shelter to customers.
- Building ornamentation was subtle and typically consisted of decorative cornices and mill worked columns. Keystones and ornamental brickwork was also present on more monumental structures. Two prominent buildings did possess imposing steeple-like towers adorned with windows.

Landscaping

- There was a modest tree canopy visible at the downtown extremities.
- A few isolated trees grew along Main Street; most were planted on the East side of the street in close proximity to the road.



Re-Imagining Main Street Alexandria - Township of North Glengarry

Comparative Observations between the Past And Present

Human Environment



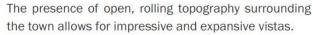
- Main Street, while still used for civic events and parades such as the Canada Day Parade and the celebration of the Franco-Ontarian flag, is no longer the central venue for the major activities that take place in Alexandria. Most of the recreational and cultural events now occur on Island Park and the cultural and social role of the traditional downtown has been diminished.
- Mill Square Park, strategically located in the heart of Main Street and in proximity to the historic Mill Pond

dam, is a public space that has become fatigued, somewhat neglected, and does not invite people to linger or engage in recreation in the downtown area.

• The downtown has lost several key neighbourhood businesses to the periphery, including the pharmacy, hardware store and butcher shop. These businesses traditionally drew people to the commercial centre and also served as important community gathering places. However, the presence of important public institutions along Main Street, such as the Township Hall, Paroisse de Sacre-Coeur Church and the local schools, are important assets.

Natural Environment

The surrounding agricultural lands form an intrinsic part of the rural identity of Alexandria.





• The presence of Mill Pond in the centre of Alexandria and in proximity to the downtown core is a significant natural asset with a strong year-round recreo-tourism potential.

Built Environment



- County Road 34, a major North-South axis route connecting Highways 401 and 417, becomes Main Street as it enters
 Alexandria. In addition, Alexandria Railway
 Station remains an important stop along the Montreal-Ottawa Via Rail corridor, receiving ten train per day.
- The streetscape of Main Street remains fairly compact with only a few significant breaks punctuating the urban fabric. There is a concentration of commercial and mixed-use buildings towards the centre of the downtown core. Strictly residential buildings tend to be located toward the fringes of the Community Improvement Plan area, while institutional/public properties are concentrated toward the southern end. There are several private and municipally-owned vacant lots toward the centre of Main Street, with two Township properties strategically-located on through-lots providing direct access to Mill Pond from Main Street and Mill Square. A large public parking lot is also centrally-located in the downtown core (see Annex 2 Plan of Alexandria).
- The width of the road, speed of the traffic, vehicular-scale street lights, inadequate crosswalks, and the strong presence of large transports trucks impacts pedestrian comfort and sense of security.
- The high volume of litter and other refuse along Main Street gives the impression of a devitalized and neglected commercial area.
- On-street parking, typically 2-hours in duration, is located on the western side of the street.
 There is additional off-street parking in one large municipally-owned, paved parking area and in a second municipally-leased, poorly-maintained and difficult to access lot at the corner of St-Paul Street.
- There is a strong visual presence of electrical posts and overhead wires.

Buildings and Architecture



- Alexandria has a rich history dating back to the establishment of the mill in 1815, around which the settlement grew. Many existing buildings are a testament to the different phases of development and prosperity of the region.
- Architectural styles along Main Street are quite diverse. Several heritage buildings have been replaced or transformed over time with more contemporary,

utilitarian architecture that does not necessarily subscribe to the architectural character of the milieu; nevertheless, a number of exceptional architectural examples remain from the turn of the last century that are in varying states of preservation, but still possess a strong restoration potential.

- Red brick and horizontal clapboard are the most common facing materials employed, though other materials, such as acrylic and varying colours of brick have been introduced in more recent years.
- The level and quality of building maintenance is variable, with several buildings showing signs of serious neglect.
- Many of the traditional second-floor balconies have been lost over time, though traces of these structures can still be seen.
- Most of the arched windows that were once commonplace on Main Street and added to the
 decorative aesthetic of the building have been replaced and the arches filled-in. Additionally,
 many of the more ornate front entrances have been replaced with more modern and plain
 single-entry doors.
- Commercial windows are inadequately exploited. Many are not well maintained and others are vacant and neglected.

Open Spaces



- The lack of landscaping features, trees and green spaces has a negative impact on the appeal of the streetscape.
- Open spaces that allow for views on Mill Pond are not sufficiently landscaped to permit areas of relaxation and visual obstruction is created by overgrown vegetation or inappropriately-located structures and/or containers.
- Mill Square Park, in the heart of downtown Alexandria, is an underutilized asset in need of embellishment and a vision.
- The unmaintained open space between the buildings combined with the poorly-structured parking areas cause discontinuity which lessens the interest of pedestrians.

Street Furniture

· Street furniture is limited along Main Street and consists of a handful of awkwardly-



positioned benches and garbage cans, which while consistent in style lack an overall inviting aesthetic. There are no bicycle racks.

- The location and number of waste receptacles has led to an abundance of litter. There are no public recycle bins.
- Lampposts are affixed on high posts, possess a highway aesthetic and are oriented toward fast-moving vehicular traffic.
- Main Street is devoid of street trees in the commercial core other than those growing in Mill Square Park, though there are a few trees planted on private residential, or public properties such as Ecole Terre-de-Jeunes.
- There are few landscaping features in front of commercial or mixed-use properties and few public planters to provide colour and greenery to Main Street.

Public Art



 Public art in Alexandria is limited to two public murals portraying the history of the community. One mural is strategically-positioned and highly visible as it conceals a vacant lot on Main Street. The second mural, in questionable condition, is somewhat concealed from view on the lateral wall of a privatelyowned building.

Signage



- Commercial, way-finding and municipal signs are of varying styles and lack uniformity.
- Private commercial signage is abundant and competes for attention.
- Many of the signs are poorly maintained, or abandoned. Other signs are not clearly visible due to their placement, or obstruction. Still others are overwhelmed by large commercial billboards or temporary mobile signage.
- There is a lack of signage identifying points of interest, parks, services and public places.
- There is an abundance of temporary or mobile signage, often installed on neighbouring properties.

Re-Imagining Main Street Alexandria

The nine (9) questions outlined below were formulated to address overarching issues and themes that emerged from a series of surveys. Said surveys include: a public survey undertaken during the Alexandria Home & Trade Show, a site survey conducted by an Urban Planner, several site visits, meetings with the CIP Working Group, informal discussions with members of the community, an analysis of Alexandria Main Street then and now photographs, and historical research.

After exploring Alexandria past and present through a series of photographs, participants were given 20-minutes to brainstorm two-to-three of the pre-assigned questions. The responses jointly developed and publicly presented by the participants are enumerated below:

Question 1: What should be Alexandria Main Street's overall character?

- Historic-chic and consistent
- Pedestrian-friendly with level sidewalks, benches, perennial plantings, metal sculpture, trees.
- More open, bright, peaceful and stimulating
- Pedestrian-friendly
- Historic feel

Question 2a: What measures could render the street pedestrian friendly (sidewalk to street)?

- Connecting Island Park to Mill Square with a walking path. People could park in the large Island Park parking facility and access the downtown by foot
- Pedestrian street crossings
- Bring flower baskets lower as they are too high
- Stop skateboarders on Main Street sidewalks
- Cement corner curb-extensions ("bulb-out")
- · Pedestrian crosswalk with lights
- · Remove parking from Main Street to widen sidewalks
- Create a bike lane
- Ban truck traffic

Question 2b: What measures could render the street pedestrian friendly (sidewalk to shops)?

- Slowly replace street lights to era-appropriate, pedestrian lights.
- Ban on-street parking entirely, place "Free Parking" signage at every intersection and expand the sidewalks.

Re-Imagining Main Street Alexandria - Township of North Glengarry

- Enforce the truck bypass and improve bypass signage
- Standardize business signs
- Add hand supports for seniors
- Awnings

Question 3: What relationship should Main Street have with Mill Pond?

- Make pond people (not goose) friendly. Follow conservationists' suggestions of tall grasses to keep geese away. Small boats will remove weeds.
- Consider a boardwalk from Priest's Mill to Island Park.
- "Gaetan Park" to be civilized (Note: reference is to the municipally-owned vacant property Opposite
 the municipal parking lot)
- Mill Pond community path with benches

Question 4: What importance should be given to heritage buildings?

- · Heritage buildings should be protected
- Professional services (architect, designer) should be provided to the owners of heritage buildings to get them started with their projects
- Heritage buildings should be preserved and alterations should be regulated to conform to the era in which they were built
- Heritage buildings should be restored, retained and enhanced
- Signs should be installed on buildings outlining their history

Question 5: What would improve the ambiance in Mill Square?

- Remove the parking and create alternatives
- Encourage business-fill storefronts

Re-Imagining Main Street Alexandria - Township of North Glengarry

- · Pedestrian crosswalks
- More landscaping
- Township should lease the overpriced land behind Mill Square Park
- New lighting

Question 6: What types of street furniture would be an asset?

- More greenery (trees, plants)
- More benches
- · Add support rails along the storefronts for bikes.

Question 7: Should Main Street have more types of public art - suggestions?

- There should be more murals by high school students and local artists.
- Art should be displayed in empty storefronts until they are occupied.
- Existing murals should be maintained.

Questions 8: What types of signage should be displayed?

- Signs should be uniform, tasteful
- · Not too many signs together in a bunch
- There should be one (1) street-facing sign per business.
- · No temporary signage should be permitted
- No neon signs should be permitted
- Possibly permit seasonal signage and/or flags.

Re-Imagining Main Street Alexandria - Township of North Glengarry

Question 9: How can access to Main Street be improved?

- Detour the trucks and transport vans away from Main Street.
- Enforce the truck detour. Make them use Country Road Bypass near the railway and MacDonald Boulevard.
- Trucks to use Bypass. Enforce with fines to generate revenues for improvements (request to county)
- More crossings for pedestrians
- More green space with benches
- Promote the history and heritage of our community in one of the buildings.
- Put historic signs on buildings (ex: This building was first used as a clothes store, etc.)
- Develop decent parking. Pave and paint lines.
- Designated parking spaces for handicapped people.
- Textured sidewalks

Other suggestions and comments:

- Need to attract customers to mitigate high rental costs.
- Establishment of an ice creme parlour to attract people who live within walking distance.

Conclusion

Re-Imagining Main Street Alexandria provided an opportunity to reflect on the image and characteristics of the physical environment of downtown Alexandria and to engage the population in a discussion on their vision of the future.

Several areas for potential actions were proposed to enhance and highlight the assets of the area and a general consensus was achieved with respect to the desired image of Alexandria Main Street, which features:

- The re-appropriation of the downtown by the community through pedestrian-friendly initiatives relating to lighting, way-finding signage, public art, landscaping features and street furniture.
- The promotion of Mill Pond, through improved access to this recreational space from Main Street and Mill Square.
- The reinforcement of Mill Square as a key public space and the heart of downtown Alexandria.
- Improving the appeal and condition of buildings and commercial signage.
- The harmonious cohabitation of pedestrians and vehicles, through improvements to pedestrian crosswalks, sidewalks, parking, and a reduction in the nuisances caused by heavy truck traffic.
- The promotion of local history and heritage.

This public session was a critical step in the preparation of the Community Improvement Plan (CIP) and will help identify opportunities and design solutions, in the goal of creating a Main Street which is a remarkable place to shop, live and do business.

In the months that follow, the Township of North Glengarry and the CIP Working Group will be working on the development of design guidelines, the creation of the framework for an incentive program and the preparation of an architectural rendering that will be presented to the community during a subsequent Town Hall meeting.

A special thank you is extended to the various individuals and organizations for their invaluable contributions to the Re-Imagining Main Street Alexandria Town Hall and to the inventory of historic photographs that was gathered for this visioning exercise, including:

Re-Imagining Main Street Alexandria - Township of North Glengarry

The Glengarry Archives and Archivist, Alan MacDonald
The Alexandria Chamber of Commerce and its President Michael Madden
The dedicated members of Arts, Culture and Heritage Advisory Committee
Le Centre Culturel les Trois p'tits points and its Director, Nicole Geoffrion
The Pioneer Museum

Mr. Dane Lanken M. Norman Lalonde Ms. Colleen Shepherd Mme Celine Martin Mr. & Mrs Bornstein

The members of North Glengarry Township Council

Re-Imagining Main Street Alexandria – Township of North Glengarry

Ecologydictionary.org. http://www.ecologydictionary.org/HUMAN_ENVIRONMENT (June 11, 2015)

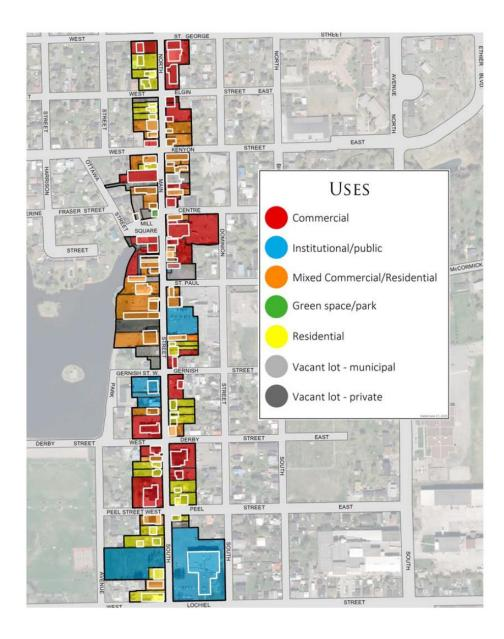
ii Simple English Wikipedia. https://simple.wikipedia.org/wiki/Natural_environment (June 11, 2015)

iii Wikipedia. The Free Encyclopedia. https://en.wikipedia.org/wiki/Built-environment (June 11, 2015)

Annex 1 Power Point Presentation: Re-Imagining Main Street Alexandria – June 23, 2015

Annex 2

Uses on Main Street Alexandria - June 2015




Re-Imagining Main Street Alexandria – Township of North Glengarry



Town Hall: Re-Imagining Main Street Maxville

June 24, 2015



Re-Imagining Main Street Maxville - Township of North Glengarry

Table of Contents

1.	Introduction	3
	Exploring our past for a better tomorrowReport on the Town Hall: Re-Imagining Main Street Maxville	
2.	Elements that Forge Identity	4
	Observations based upon analysis of "Then" Photos Comparative observations between the "Past and Present	4 7
3.	Re-Imagining Main Street Maxville	11
4	Conclusion	16

Exploring our past for a better tomorrow

The image of any municipality, downtown, or commercial street is the result of an evolution that defines its characteristics and its uniqueness. The various elements that comprise the image of a street or district influence the perception of its users and passers-by. These unique characteristics leave residents, consumers and visitors with impressions that can attract, seduce, leave them indifferent, or even repel them.

We are attracted by the distinctiveness of towns that are traversed by a river, are nestled in a valley, or crossed by a patchwork of streets bordered by picturesque architecture. We appreciate the welcoming nature of a commercial street where the signage and window displays create a special ambiance that is complemented by the appeal of its architecture. Similarly, the presence of vegetation and eye-catching street furniture that favours strolling, shopping and relaxing are desired elements. However, the image of an area can be easily compromised by neglect or the loss of identifying characteristics that provide the area with its uniqueness.

Embarking on a revitalisation process causes us to reflect on the image that the community projects and the measures that should be undertaken to reinforce, enhance or even modify the area, with the goal of improving the quality of life of residents, piquing the curiosity and interest of visitors and encouraging the establishment of businesses that subscribe to the vision of development.

Promoting the elements that distinguish downtown Maxville from other surrounding communities was the focal point of the *Re-Imagining Main Street Maxville* public consultation. *Re-Imagining Main Street Maxville* will provide the foundation for a common vision that will ensure that the planning of physical improvements are largely supported by the community.

Report on the Town Hall: Re-Imagining Main Street Maxville

What features typify the image of downtown Maxville? What are the elements that should be conserved or highlighted? What are the means that should be undertaken to reinforce the characteristics of Main Street?

As part of the revitalization process of Maxville Main Street, the Township of North Glengarry invited the general population to a *Re-Imagining Main Street* special Town Hall meeting on June 24, 2015 at the Maxville & District Curling Club.



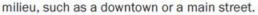
Re-Imagining Main Street used historic and current photographs to provide an overview of the history and physical evolution of the commercial core (see Annex 1). More than fifty participants were guided through an analysis of the downtown environment and the elements that give Main Street Maxville its unique charm and flavour. They then broke into working groups to brainstorm

assigned questions pertaining to how they would re-imagine Main Street in the future.

Re-Imagining Main Street Maxville - Township of North Glengarry

Elements that forge identity

The following themes were used in the collective analysis of Main Street Maxville. These themes were specifically chosen as they represent the elements that forge the identity and image of any





Human Environment:

The "human environment" is defined as the relationship of people with their environment, including the physical, biological, cultural, social and economic factors of a given area.

Natural Environment

The « natural environment » is an environment that is not influenced by people. It refers to all living and non-living things that are naturally on earth."

Built Environment

The "built environment" is defined as the human-made space in which people live, work and recreate on a day-to-day basis.ⁱⁱⁱ

Observations Based Upon Analysis of "Then" Photographs

Human Environment

 Main Street was the primary retail and service centre of Maxville. It also served as the official community gathering place for a variety of celebrations, special events and parades.



Re-Imagining Main Street Maxville - Township of North Glengarry

Natural Environment

- The Town of Maxville was surrounded by sprawling agricultural lands.
- The flora and fauna were core features of the rural landscape.



Built Environment

- The arrival of the Canadian Atlantic Railway in 1882, played a large role in the development of Maxville's commercial operations. The railroad contributed to local economic growth, the creation of employment, the expansion of the population and to the reinforcement of Main Street as a commercial hub.
- The streetscape of Main Street at beginning of the 20th Century was typically comprised of two-storey buildings constructed right up to the sidewalk with a commercial use on the ground floor. Many of the structures erected subsequent to the disastrous fire of 1921 maintained their original street alignment and volume.
- Signage was discretely affixed to the wall or, in later years, hung perpendicular to the building and was typically oriented toward the pedestrian.
- On-street parking of horse-drawn carriages, and later vehicles, was permitted on both sides of the street.



- Decorative elements tended to be reflected in the architecture of the buildings, rather than in the public space; however, the modest, low-level street lights and the occasional bollard added embellishment to the village without compromising function.
- The electrical poles had a strong visual presence, particularly given their placement in the public right-of-way.
- The sidewalks, whether constructed of wood or later of concrete, only appeared wideenough to allow for the passage of two people walking side-by-side.

Buildings and Architecture

- Buildings were constructed primarily of red brick, though wood clapboard and concrete block with stone finish could also be found, particularly post-1921.
- Front porches and second-floor balconies extended the buildings into the public domain and helped to enliven the street.
- Window openings were typically symmetrical, either rectangular or arched, and usually taller than wide. Most entrance doors were adorned with a transom window and the second floor windows tended to be guillotine-style.



- Shop windows were large and principal facades often adorned with commercial awnings to shade the displays and to provide shelter to customers.
- Building ornamentation was subtle and typically consisted of decorative cornices and mill worked columns and railings.

Landscaping

- There was a pronounced tree canopy visible at the residential extremities of Main Street.
- Several stand alone trees sheltered the sidewalks in the commercial area.



Comparative Observations between the Past and Present

Human Environment



- Main Street is still used for occasional civic events such as the annual Village Sidewalk Sale and the Santa Claus Parade; however, many of the major activities take place in and around the Maxville Fairground and the cultural and social role of the traditional core area has been diminished.
- The property of the former King George Hotel, demolished in 2014, and now referred to locally as "King George Park", has been recently appropriated by the community as a recreational space and the site of the weekly farmers market from May through October.
- Main Street has lost several key neighbourhood businesses such as its grocery store and its barber shop, which also served as important community gathering places.

Natural Environment



- The surrounding agricultural lands form an intrinsic part of the identity of Maxville. The natural and rural environment in which Maxville developed is important to its identity and is discernible by the presence of rolling hills and fields which create impressive vistas.
- The northernmost entrance to Maxville is marked by the presence of a small wooded park with a stand of mature conifers.

Built Environment



- County Road 20, a major North-South axis route connecting Highways 417 and County Road 43, becomes Main Street as it enters Maxville Village. In addition, while the train station was demolished long ago, the rails are still functional and cut Main Street in two. Via Rail trains still traverse Maxville at regular intervals and high speeds connecting Montreal and Ottawa.
- The streetscape of Main Street remains fairly compact, with a concentration of commercial and mixed-use buildings toward the centre of the village, institutional uses just south of the commercial core, and residential uses on the fringes of Main Street. As a result of the buildings being destroyed by fire, there are two large privately-owned, developable vacant lots at the two extremities of the village. There is also a large municipally-owned vacant lot that was created through the demolition, of the neglected King George Hotel (see Annex 2 – Plan of Maxville).
- The presence of three well-maintained churches in the heart of Main Street with a fourth church on an adjacent street, attract people to the commercial sector.
- The width of the road, speed of the traffic, lack of crosswalks, lighting of the street and the
 presence of large transport trucks impacts pedestrian comfort and sense of security.
- On-street parking is interspersed on both sides of Main Street with one large privately-owned, semi-paved and poorly-maintained parking area next to the LCBO building.
- The presence of residential properties on the fringes of Main Street provides greenery and is
 where the majority of the tree canopy is found. Green space is notably absent in the
 commercial portion of the street, however, there are spaces between buildings in which
 small islands of greenery could be created.
- There is a strong visual presence of electrical posts and overhead wires.

Buildings and Architecture

- Maxville has a long and vibrant history; many existing buildings are a testament to this rich past.
- Architectural styles along Main Street are relatively similar and tend to subscribe to the vernacular and boomtown styles.

Re-Imagining Main Street Maxville - Township of North Glengarry

Red brick and horizontal clapboard are the most common facing material employed.



- Vertically-oriented windows with upper arches are characteristic of many of the residential homes, while windows on commercial buildings tend to be angular.
- The level and quality of building maintenance is variable, but most have not lost their restoration potential and many have preserved their original architectural features,

though there have been some modifications.

- Many traditional second-floor balconies have been lost over time, though remnants of these structures can still be seen.
- Commercial windows are inadequately exploited. Some are not well maintained and others are vacant and neglected.
- The majority of buildings along Main Street are two-storey structures with a few single-storey, boomtown-style constructions interspersed.
- There have been a few new buildings or transformations that have been inserted into the urban fabric of Main Street that do not necessarily subscribe to the traditional architectural character of the sector, for example, the current Maxville Post-Office.





- The only municipally-designated recreational area on Main Street is situated at a roadside location at the northernmost extremity of Maxville (a significant distance from the activities of the commercial centre).
- The vacant lot formerly occupied by the King George Hotel, has been transformed and maintained by the Township and community

volunteers as a public gathering space. The seasonal farmers' market, previously established in the LCBO parking lot across the street, has been relocated to the King George property, further reinforcing its value as a public park.

Re-Imagining Main Street Maxville - Township of North Glengarry

 Two large, privately-owned open spaces, the former John Deere Dealership and the former Toyota Dealership, are situated at each extremity of Main Street, in residential settings, and are conducive to development projects.

Street Furniture



- Street furniture is limited along Main Street and what exists is typically concentrated on the King George property.
- There is no consistency in the style of benches, tables and garbage cans.
- The location and number of waste receptacles has led to the existing planters doubling as trash bins.
- Lampposts are affixed high on the electric poles and possess a highway aesthetic designed for fast-moving vehicular traffic.
- The presence of residential and church properties provides greenery in the front setbacks at the peripheries of the commercial core; however the there is little in the way of landscaping or street trees in the central commercial area.
- The seasonal tourism kiosk is placed in the LCBO parking abutted against an adjacent building and can be easily overlooked by passers-by.

Public Art



- Public art in Maxville is limited in scope, but is strategically visible.
- The seasonal installation of banners representing clan tartans embellishes the streetscape while promoting the strong Scottish heritage of the community.
- A modest Celtic-themed mural has been created on the side of a privately-owned commercial building that reflects both the nature of the shop and the roots of the community.
- A large painted wood statue of a Highland Piper greets people as they arrive in Maxville and reinforces the Celtic roots and pride of the community.

Re-Imagining Main Street Maxville - Township of North Glengarry

Signage



- Commercial, way-finding and municipal signs are of varying styles and lack uniformity.
- Private commercial signage is not overwhelmingly abundant and apart from a few exceptions, is reasonable in terms of quantity, colour and dimensions.
- Some signage is poorly maintained, or abandoned. Other signs are not clearly visible due to their placement or obstruction, and still others overwhelmed by large commercial billboards.
- There is a lack of signage identifying points of interest, parks, services and public places.

Re-Imagining Main Street Maxville

The eight (8) questions outlined below were formulated to address overarching issues and themes that emerged from a series of surveys. Said surveys include: a public survey undertaken during the annual Maxville Village Sidewalk Sale, a site survey conducted by an Urban Planner, several site visits, meetings with the Community Improvement Plan (CIP) Working Group, informal discussions with members of the community, an analysis of Maxville Main Street then and now photographs, and historical research.

After exploring Maxville past and present through a series of photographs, participants were given 20 minutes to brainstorm two-to-three of the pre-assigned questions. The responses jointly developed and publicly presented by the participants are outlined below:

Ouestion 1: What should be Maxville Main Street's overall character?

- Family-friendly
- · Historical turn-of-the-century, small town charm
- Green with edible landscaping features

Re-Imagining Main Street Maxville - Township of North Glengarry

- Emphasize Scottish pride (Bilingual English/Gaelic signs)
- Reflect and embrace our cultural and built heritage
- Small town flavour with development (full stores, not box stores. More housing to increase the population)

Question 2: What measures could render the street pedestrian friendly?

- Reduced on-street parking
- Visible crosswalks at the Post Office, Home Hardware and between the LCBO and King George property
- Replace existing lampposts with shorter ones
- · Reduce the speed limit
- Add transport toll booth
- More Stop Signs
- Move Chamber of Commerce Kiosk to the King George property
- Create a community gathering space at the "King George Park"
- Mobile-friendly sidewalks (accessible, strollers)
- Clean streets
- Improve the quality of the sidewalks
- More benches, especially for seniors
- Make the park on the north side more obvious with signage and a clean-up
- Add more benches and a skating rink to the "King George Park"

Question 3: What relationship should Main Street have with the frontage of its churches?

- Remain the same as it is with green frontage and well-maintained
- Plant trees, where possible
- Maintain frontage
- Fine as they are

Question 4: What importance should be given to heritage buildings?

- Try to maintain original heritage look
- Restore/rebuild verandahs
- Informative plaques explaining the history and significance of the buildings
- · Funding for improvement and maintenance of heritage buildings
- . "Soul of the Village" modelled on the Cornwall example "Heart of the City"
- Beautification of vacant buildings' windows

Question 5: What would improve the ambiance on the King George property?

- More landscaping, flower bins, or raised flower beds, but leave room for the market
- Small tables and chairs
- More benches
- Heritage mural
- Bandstand or small gazebo
- Stately trees, larger tree canopy
- Skating rink

- Swings/gliders for seniors
- Quaint lighting (LED or solar)
- Flower beds
- Shaded sitting areas
- Use blank walls (ex: screen movie nights)
- Monument and lighting for ambiance
- Seasonal decorations
- More activities
- Public washrooms
- Move kiosk

Question 6: What types of street furniture would be an asset?

- . More benches with built-in planters, which would also increase foliage
- Bury the wires and get rid of the poles
- · Lower the streetlights which should be for pedestrians, not vehicles
- Add fence/trellis along the Muir wall in "King George Park" with a garden alongside.
- Add canopies on businesses of a similar style and colour with a choice of 3 or 4 types
- Plaques on the historical buildings explaining the building's historical significance
- Planters in front of commercial buildings
- Same benches down Main Street
- Similar garbage receptacles
- Historic lampposts with decrease light intensity in the core commercial zone

Question 7: Should Main Street have more types of public art - suggestions?

- King George mural on Muir's building
- Should have art displays in the storefronts
- Murals with proper materials
- · When Main Street is repaved, "fancify" the crosswalks

Questions 8: What types of signage should be displayed?

- Commercial buildings should have perpendicular signs standardized size and brackets.
- No sandwich signs on sidewalks
- Street name signs should have larger print, be "antiquey", visible and recessed
- Remove signs not be used (ex: Pronto, John Deere)
- Remove excess wiring some are "rat nests"
- Improve signage at Main and Mechanic Street and lower the shrubs at the corner for better visibility.
- Lighting on signage
- · Don't be too strict, allow both wall and hanging signs
- Decrease busy signage
- Remove empty, vacant signs
- Install signage linked to walking tour (ex: four churches of Maxville, expand tour)
- Village signs and banners
- Improve Fairgrounds signage and character (importance of the games)
- Signs outside the Village should use "Celtic Heartland" branding

Re-Imagining Main Street Maxville - Township of North Glengarry

Use tartans on signs

Other suggestions and comments submitted by participants:

- · Public washrooms possible in the "King George Park" area.
- Add more parking lots
- Have a "Clean the Town Day" and encourage students do their community hours.
- Have music or community events at "King George Park" (movies, concerts, etc.)
- Do some "weed" control
- More frequent street cleaning by the Township
- Hold guided tours during festivals

Conclusion

Re-Imagining Main Street Maxville provided an opportunity to reflect on the image and characteristics of the physical environment of downtown Maxville and to engage the community in a discussion on their vision of the future.

Several areas for potential actions were proposed to enhance and highlight the assets of the area and a general consensus was achieved with respect to the desired image of Maxville Main Street, which features:

- The re-appropriation of the downtown by the community through pedestrian-friendly initiatives relating to lighting, way-finding signage, public art and street furniture.
- The preservation, beautification and promotion of the recreational space on the former King George Hotel property, which is locally-known as "King George Park", and its reinforcement as a key public space in the heart of Main Street Maxville.
- Improving the appeal and condition of buildings and commercial signage.
- Harmonious cohabitation of pedestrians and vehicles, through improvements to pedestrian crosswalks, sidewalks, parking, reduced driving speed and a reduction in the nuisances caused by heavy truck traffic.

Re-Imagining Main Street Maxville - Township of North Glengarry

The promotion of local history, heritage and Scottish culture.

This public session was a critical step in the preparation of the Community Improvement Plan (CIP) and will help identify opportunities and design solutions, in the goal of creating a Main Street which is a remarkable place to shop, live and do business.

In the months that follow, the Township of North Glengarry and the CIP Working Group will be working on the development of design guidelines, the creation of the framework for an incentive program and the preparation of an architectural rendering that will be presented to the community during a subsequent Town Hall meeting.

A special thank you is extended to the various individuals and organizations for their invaluable contribution to the Re-Imagining Main Street Maxville Town Hall and to the inventory of historic photographs that was gathered for this visioning exercise, including:

The Glengarry Archives and Archivist, Alan MacDonald
The Maxville & District Chamber of Commerce
The dedicated members of Arts, Culture and Heritage Advisory Committee
Le Centre Culturel les Trois p'tits points and its Director, Nicole Geoffrion
The Pioneer Museum
Maxville Manor
Dane Lanken
The members of North Glengarry Township Council

Ecologydictionary.org. http://www.ecologydictionary.org/HUMAN_ENVIRONMENT (June 11, 2015)

[&]quot;Simple English Wikipedia. https://simple.wikipedia.org/wiki/Natural environment (June 11, 2015)

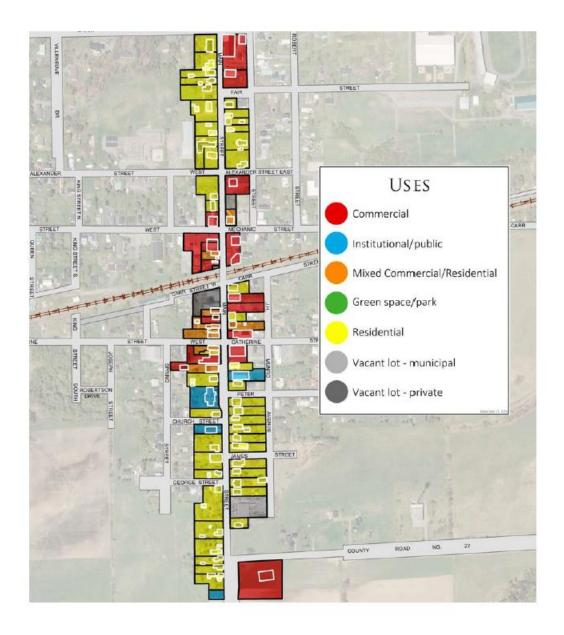
Wikipedia. The Free Encyclopedia. https://en.wikipedia.org/wiki/Built_environment (June 11, 2015)

Annex 1

Power Point Presentation: Re-Imagining Main Street Maxville - June 24, 2015

Annex 2

Uses on Main Street Maxville - June 2015



APPENDIX 4: BY-LAW 32-2018 DESIGNATING THE CIP PROJECT AREAS

THE CORPORATION OF THE TOWNSHIP OF NORTH GLENGARRY

BY-LAW No. 32-2018

A By-law to Designate Community Improvement Project Areas within the Corporation of the Township of North Glengarry.

WHEREAS the Council of the Corporation of the Township of North Glengarry has an Official Plan that contains provisions relating to community improvement;

AND WHEREAS the lands hereinafter described are part of that area covered by the Official Plan of the Township of North Glengarry;

AND WHEREAS Section 28 (2) the *Planning Act*, R.S.O. 1990, Chapter P. 13, as amended, states that where there is an Official Plan in effect in a local municipality that contains provisions relating to community improvement in the municipality, the council of the municipality may, by By-law, designate the whole or any part of an area covered by such an official plan as a community improvement project area for the purpose of preparing a Community Improvement Plan;

AND WHEREAS Section 28(1) of the *Planning Act* defines a 'community improvement project area' as a "municipality or an area within a municipality, the community improvement of which in the opinion of the council is desirable because of age, dilapidation, overcrowding, faulty arrangement, unsuitability of buildings or for any other environmental, social or community economic development reason";

AND WHEREAS the Council of the Township of North Glengarry deems it expedient and in the interest of the municipality to designate the lands hereinafter described as the Township of North Glengarry Community Improvement Project Areas;

AND WHEREAS the Municipality did adopt By-law No. 33-2017 on August 8th, 2017;

AND WHEREAS the Municipality wishes to amend By-law No. 33-2018 as it pertains to the designation of lands;

NOW THEREFORE THE COUNCIL OF THE CORPORATION OF THE TOWNSHIP OF NORTH GLENGARRY HEREBY ENACTS AS FOLLOWS:

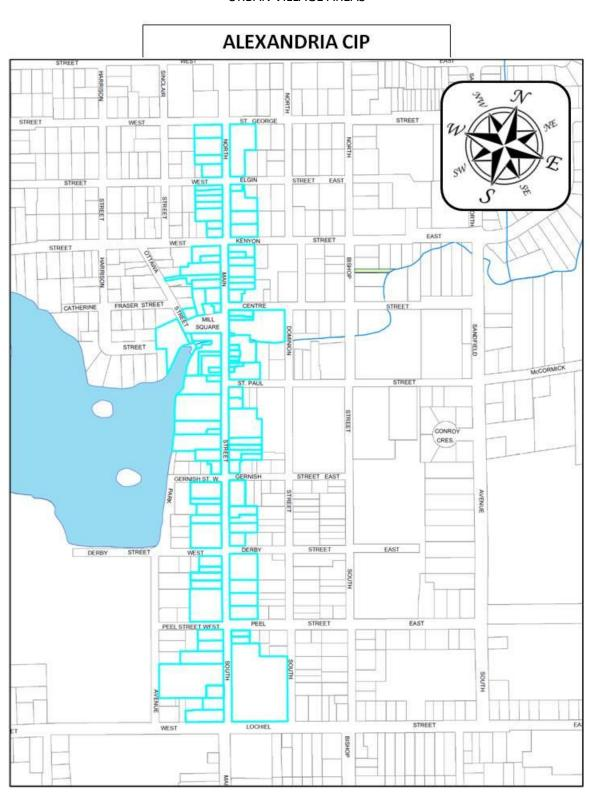
- 1. Pursuant to Section 28 (2) of the *Planning Act*, R.S.O. 1990, as amended, the following lands are hereby designated as Community Improvement Project Areas and that these areas of land and premises situated, being in the Township of North Glengarry and being composed of those areas of land which are shown on Schedules "A-1, A-2, B-1, B-2, B-3, B-4, B-5, B-6, B-7, B-8 and C" attached and referred to hereto as the Township of North Glengarry Community Improvement Project Areas, be more particularly describe as follows:
 - A. That the Community Improvement Project Areas, as illustrated by "Schedule A-1" and "Schedule A-2", are hereby designated as the Urban Village Areas; and,
 - B. That the Community Improvement Project Areas, as illustrated by "Schedule B-1", "Schedule B-2", "Schedule B-3", "Schedule B-4", "Schedule B-5", "Schedule B-6", "Schedule B-7", and "Schedule B-8", are hereby designated as the Rural Hamlets Areas; and,
 - C. That the Community Improvement Project Area, as illustrated by "Schedule C" is hereby designated as the Commercial Fringe Areas, Industrial Zones, and Identified Buildings of Significant Heritage Interest.
 - D. That the Community Improvement Project Area, as illustrated by "Schedule D" is hereby designated as the Regional Incentives Area.
- 2. That this By-law shall come into full force and take effect on the final passage thereof.

READ a first, second, third time and enacted in Open Council this 25th day of June, 2018.

CAO/Clerk / Deputy Clerk	Mayor / Deputy Mayor
I hereby certify this to be a true copy of leffect.	By-law No. 32-2018, and that such by-law is in full force and
	CAO/Clerk / Deputy Clerk

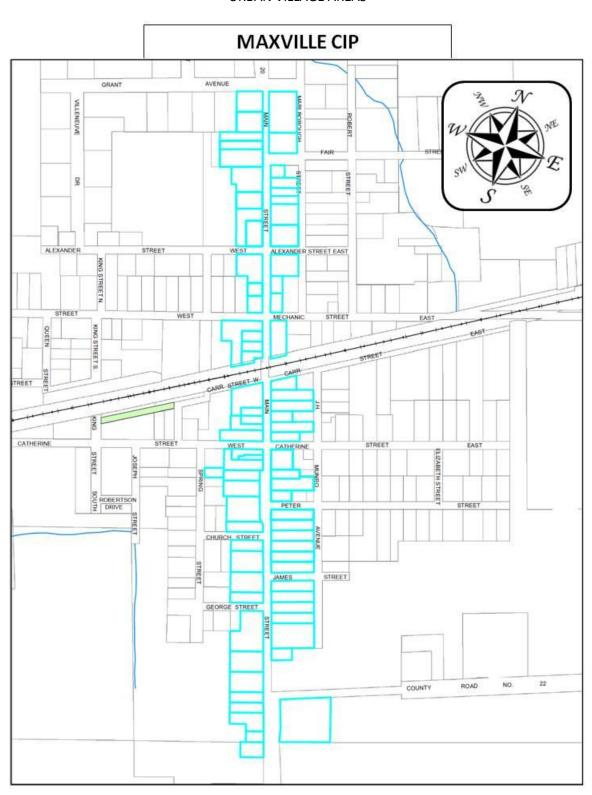
Schedule "A-1" to By-Law 32-2018

"URBAN VILLAGE AREAS"



Schedule "A-2" to By-Law 32-2018

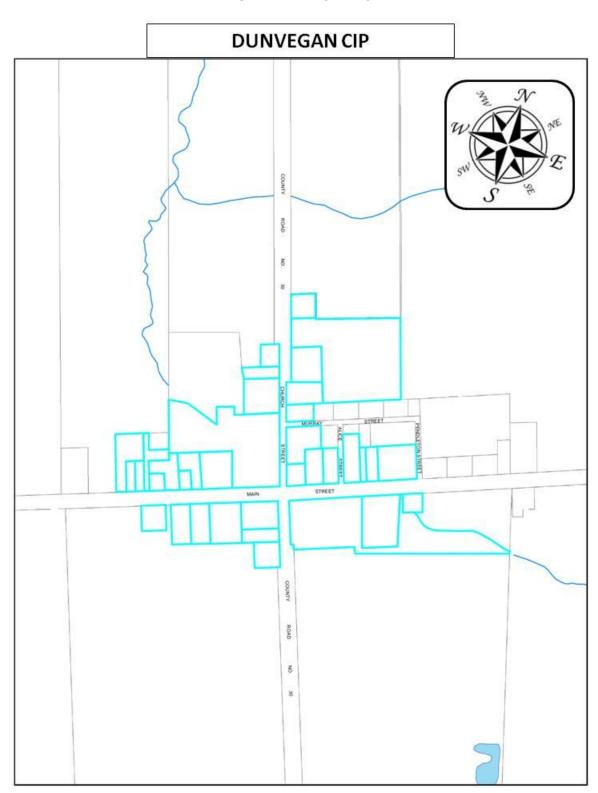
"URBAN VILLAGE AREAS"

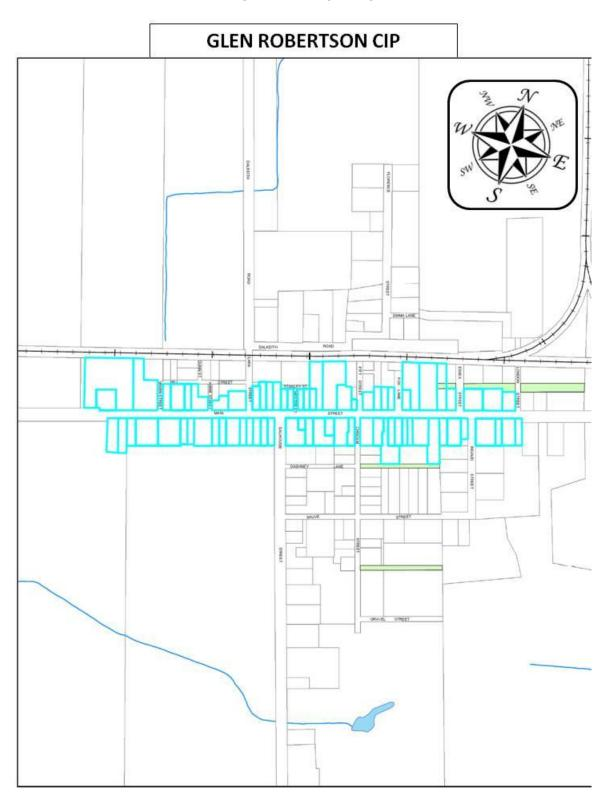


APPLE HILL CIP 2 12 35 36

DALKEITH CIP

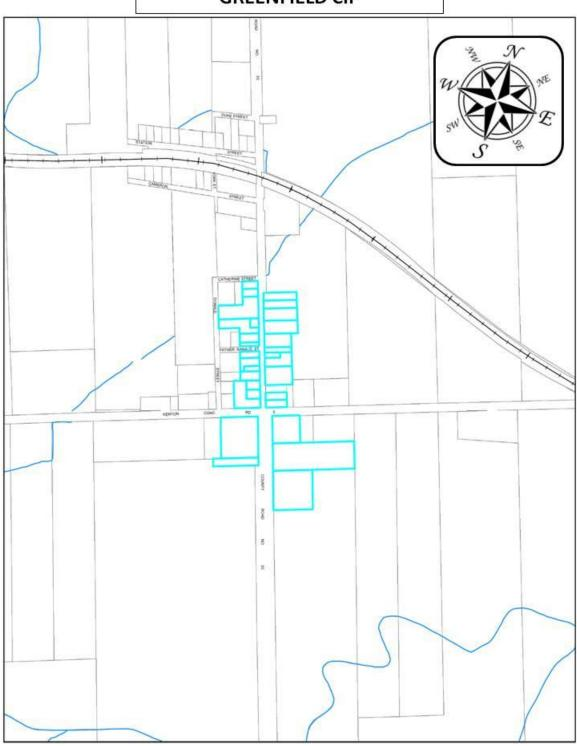
DOMINIONVILLE CIP 16

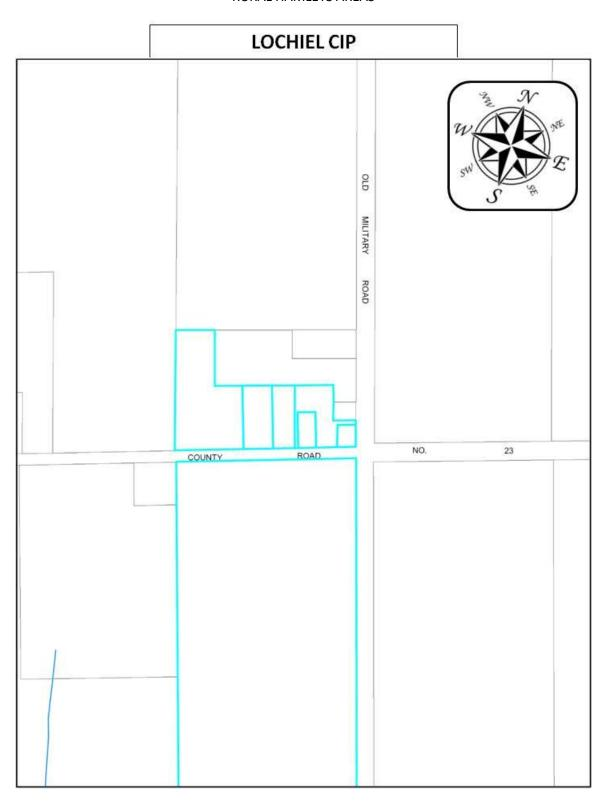




GLEN SANDFIELD CIP

GREENFIELD CIP

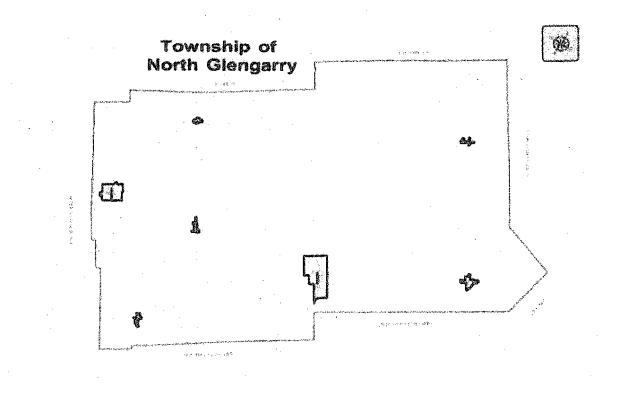




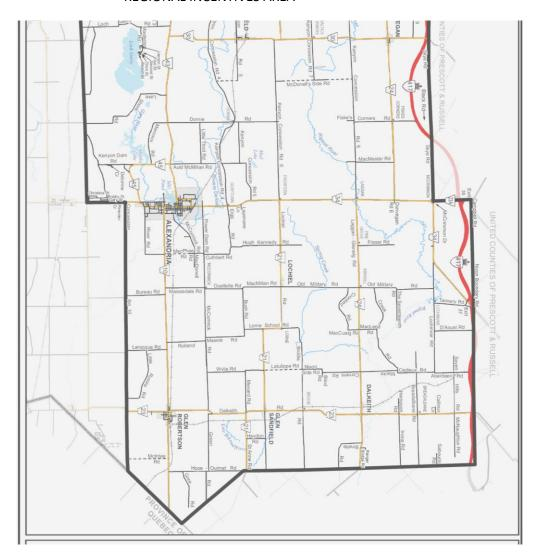
Schedule "C" to By-Law 32-2018

COMMERCIAL FRINGE AREAS, INDUSTRIAL ZONES AND

IDENTIFIED BUILDINGS OF SIGNIFICANT HERITAGE INTEREST



"REGIONAL INCENTIVES AREA"

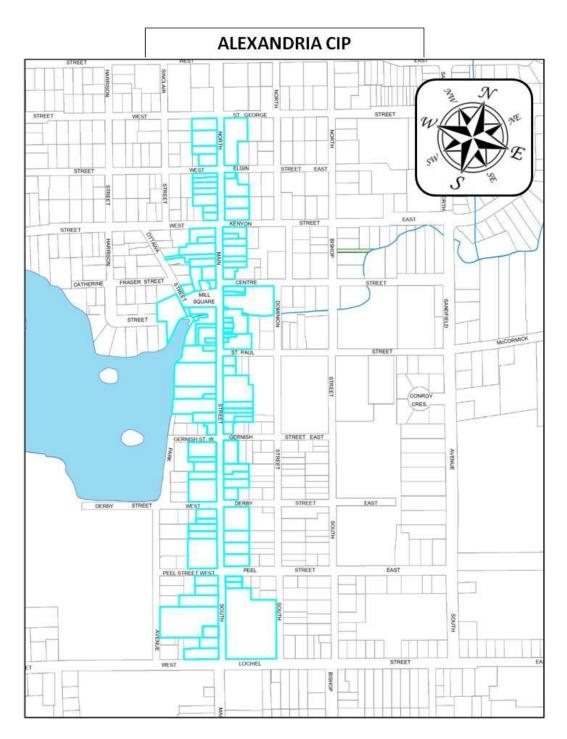


APPENDIX 5: CIP PROJECT AREA DESCRIPTIONS

Phase One (Year 1-2)

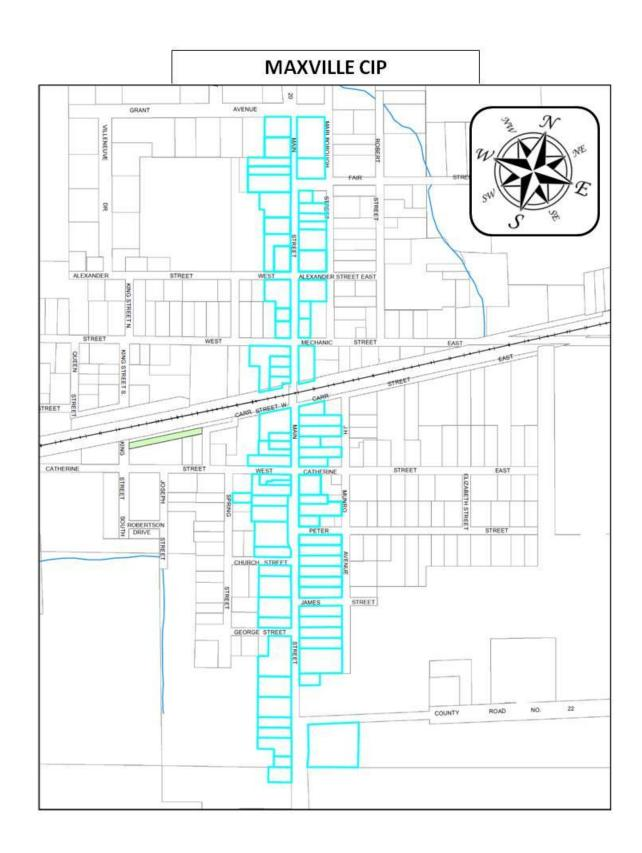
Alexandria

The Community Improvement Area for the downtown of Alexandria is situated along the main North-South corridor of SDG Highway 34 / Main Street, between Lochiel and St. George Streets, including the area of Mill Square.



Maxville

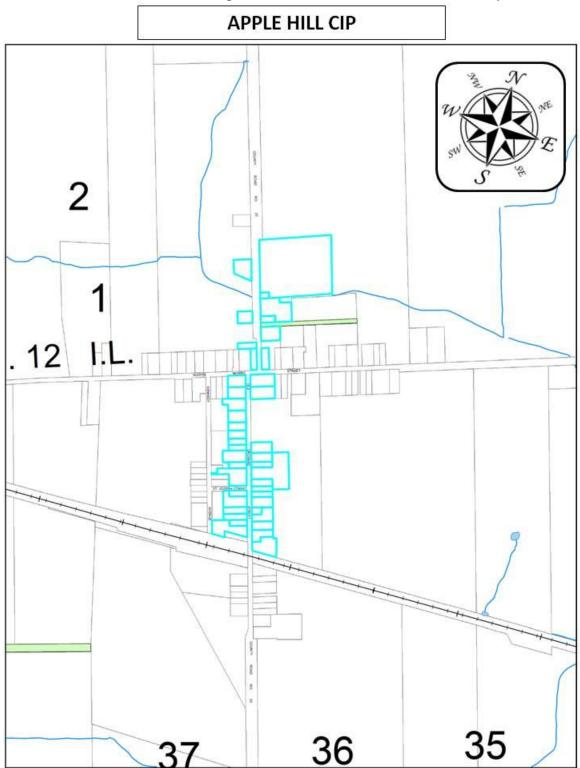
The Community Improvement Area for the Village of Maxville is situated along the main North-South corridor of County Road 20/Main Street, between County Road 22 and Grant Avenue.



Phase Two (Year 3)

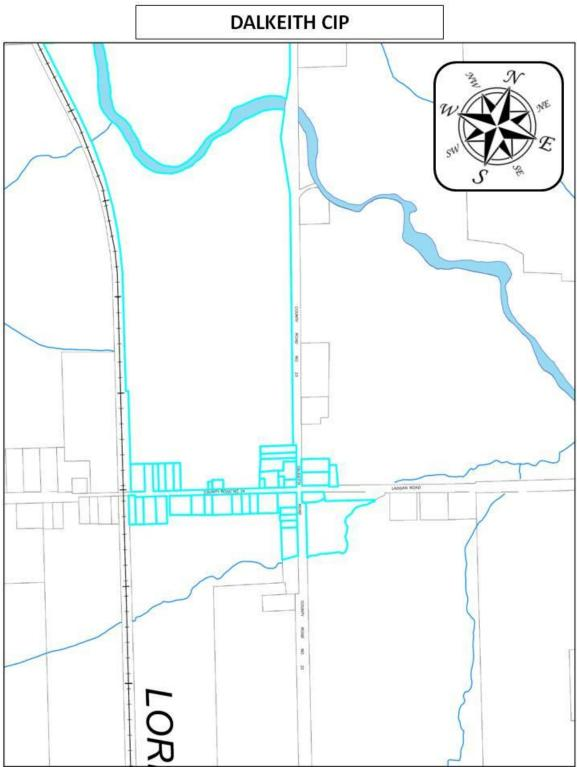
Rural Hamlet – Apple Hill

The Community Improvement Area for the Hamlet of Apple Hill is situated between the civic addresses of 3685 and 3771 situated along the main North-South corridor of County Road 20



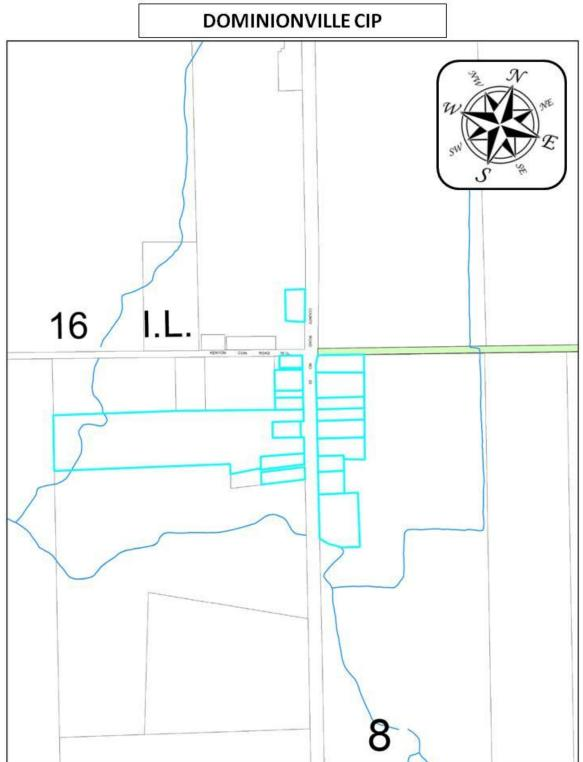
Rural Hamlet - Dalkeith

The Community Improvement Area for the Hamlet of Dalkeith is situated between the civic addresses of 1860 and 1886 situated along the main North-South corridor of County Road 23 and the civic addresses of 21892 and 21965 situated along the main East-West corridor of County Road 24



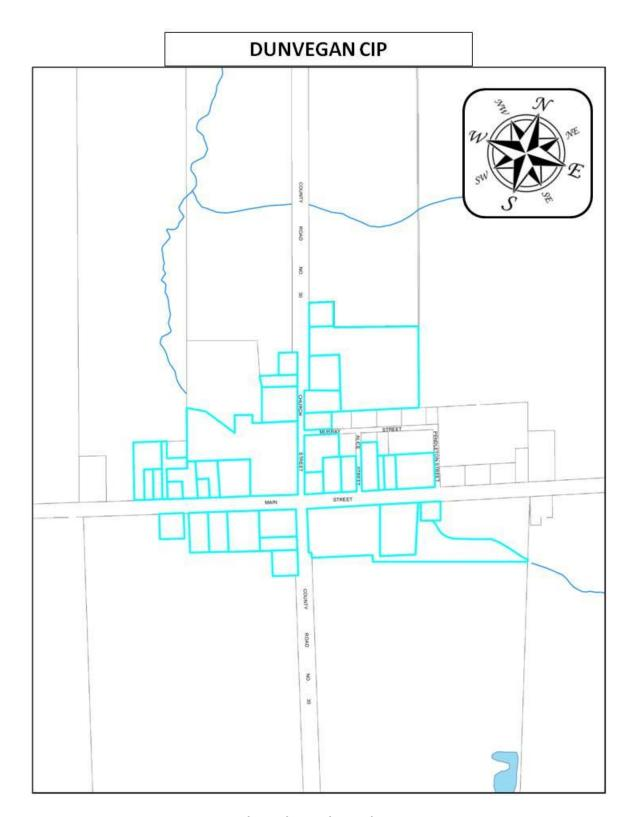
Rural Hamlet - Dominionville

The Community Improvement Area for the Hamlet of Dominionville is situated between the civic addresses of 2862 and 2926 situated along the main North-South corridor of County Road 20.



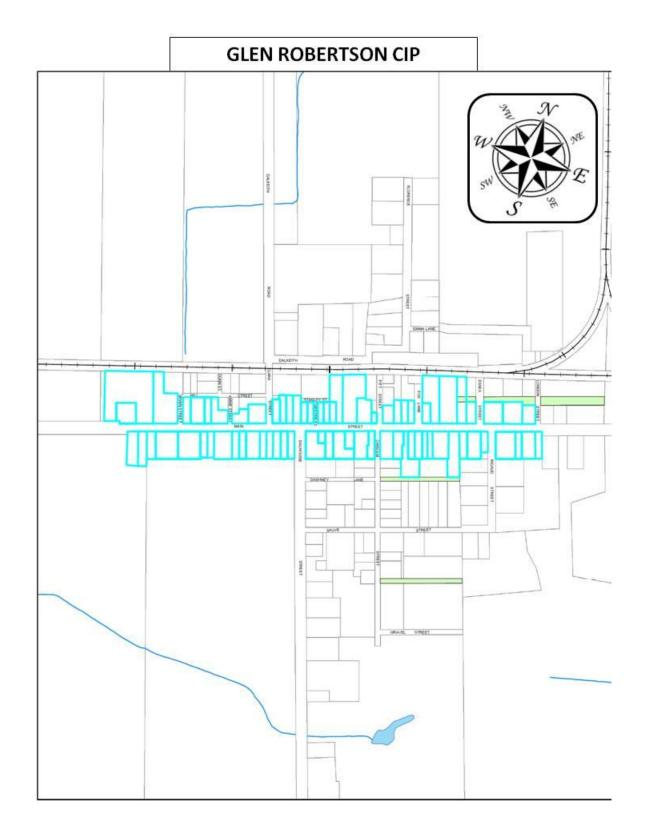
Rural Hamlet - Dunvegan

The Community Improvement Area for the Hamlet of Dunvegan is situated between the civic addresses of 1595 and 1654 situated along the main North-South corridor of County Road 30 and the civic addresses of 19041 and 19110 situated along the main East-West corridor of County Road 24.



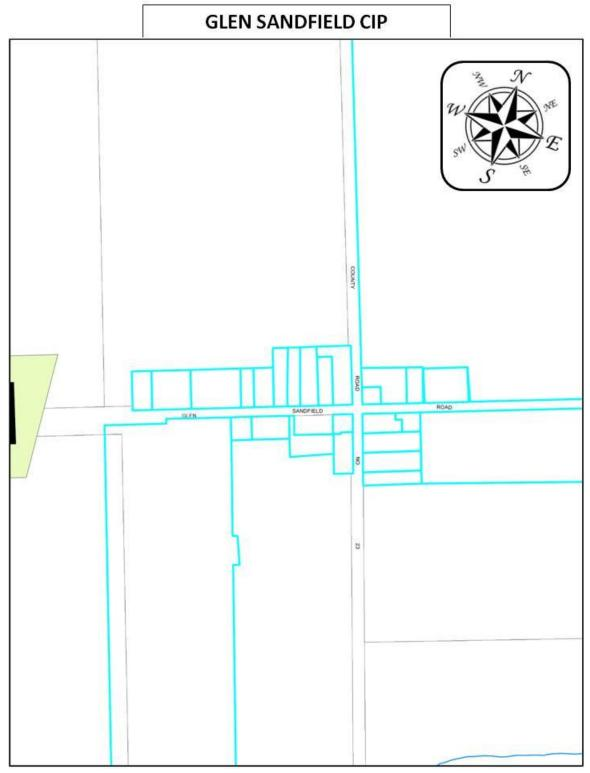
Rural Hamlet - Glen Robertson

The Community Improvement Area for the Hamlet of Glen Robertson is situated between the civic addresses of 21994 and 21875 along the main East-West corridor of County Road 10.



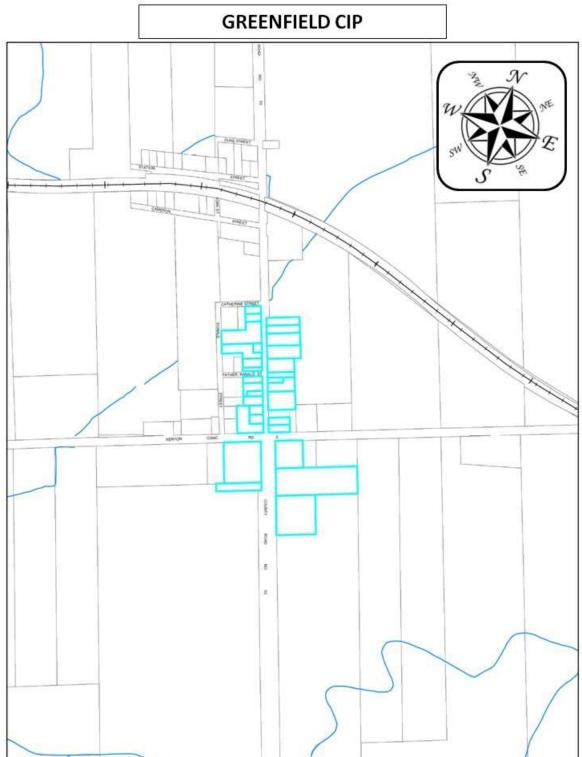
Rural Hamlet - Glen Sandfield

The Community Improvement Area for the Hamlet of Glen Sandfield is situated between the civic addresses of 2601 and 2631 along the main North-South corridor of County Road 23 and the civic addresses of 21881 and 21945 along the main East-West corridor of County Road 21.



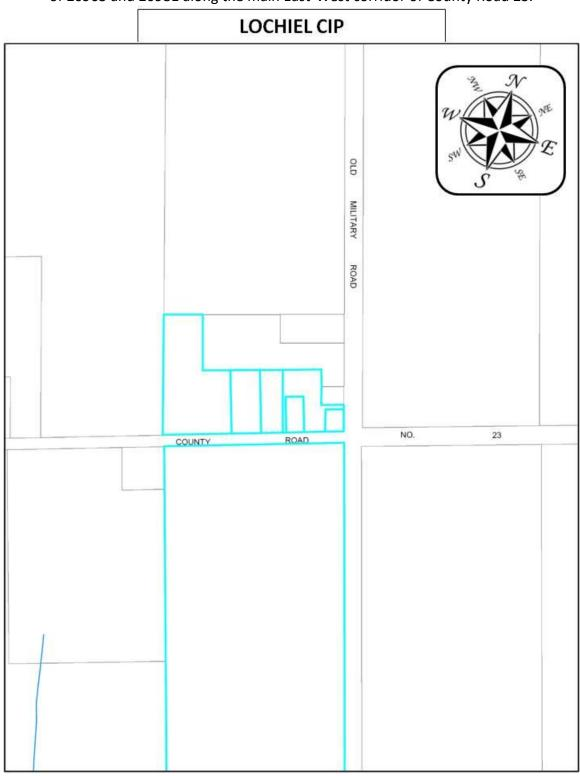
Rural Hamlet - Greenfield

The Community Improvement Area for the Hamlet of Greenfield is situated between the civic addresses of 2776 and 2833 along the main North-South corridor of County Road 30.



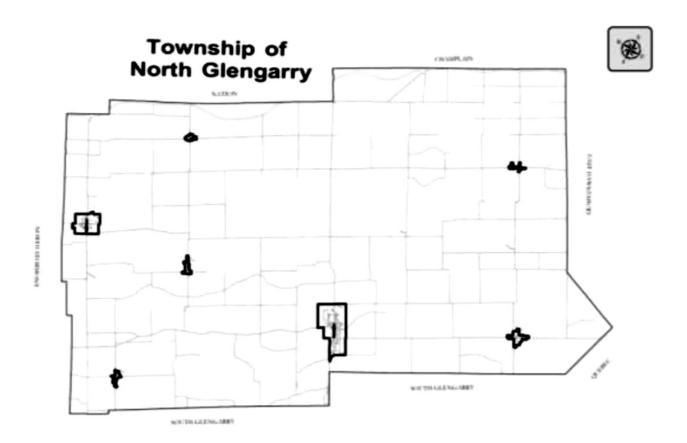
Rural Hamlet – Lochiel

The Community Improvement Area for the Hamlet of Lochiel is situated between the civic addresses of 20963 and 20981 along the main East-West corridor of County Road 23.



Phase Three (Year 4 -5)

All non-residential buildings, as well as buildings that have been identified on the North Glengarry Heritage Register as being of significant heritage interest.



11. SECTION REGIONAL INCENTIVES PROGRAM



1 INTRODUCTION AND CONTEXT

1.0 PURPOSE

This section of the Community Improvement Plan (CIP) is supported and funded by the United Counties of Stormont, Dundas and Glengarry (SDG or the County). The County developed these regional incentives as part of a progressive framework to support broad economic development goals. As an upper-tier municipality with six unique local municipalities, SDG provides regional funding through this Program to advance economic priorities with demonstrable County-wide benefits.

Regional economic initiatives focus on projects linked to agriculture-related uses, Adaptive re-use of commercial, industrial, and institutional buildings/structures, and the development of roofed accommodations across the County. The County offers customized financial programs within these areas based on the annual priorities of County Council.

1.1 AUTHORITY UNDER THE PLANNING ACT

Section 28 of the *Planning Act* permits local municipalities to adopt CIPs to encourage revitalization, redevelopment, and to advance local economic priorities. These programs help address community planning issues, breathe life into downtowns, and support key sectors within the region.

The Planning Act allows upper-tier municipalities to participate in local CIPs through Section 28 (7.2), as follows:

Grants or loans between upper and lower-tier municipalities

The Council of an upper-tier municipality may make grants or loans to the council of a lower-tier municipality and the council of a lower-tier municipality may make grants or loans to the council of the upper-tier municipality, for the purposes of carrying out a community improvement plan that has come into effect, on such terms as to security, and otherwise, as the council considers appropriate. This can only be done if the official plan of the municipality making the grant or loan contains provisions relating to the making of such grants or loans.

1.1.1 SDG OFFICIAL PLAN

The SDG Official Plan serves as the Official Plan for the entire region. This Plan includes two key policies that support the County's participation in local CIP programs:

3.5.1.10 Community Improvement

Local municipalities may undertake community improvement projects as authorized under Section 28 of the Planning Act (see Section 8.12.5). County Council may also make grants or loans to the Council of a lower tier municipality for the purpose of carrying out a community improvement plan, on such terms as Council considers appropriate.

8.12.5 Community Improvement

A Local municipality may, subject to the provisions of the Planning Act, carry out physical
improvements within the community. The County may also make grants or loans to the Council of a
local municipality for the purpose of carrying out a community improvement plan, on such terms as
Council considers appropriate. In establishing a Community Improvement Area, consideration shall be

given to the following matters:

- a. The extent or deficiencies in public services, public service facilities or infrastructure;
- Building stock, including municipal buildings, which do not meet a Local Municipality's Property Standards By-law;
- c. The presence of vacant buildings/lands that could be developed, re-developed or converted to another use;
- d. The opportunity to expand the supply of housing;
- e. The need to improve the streetscape or aesthetics of an area;
- f. The presence of incompatible land uses;
- g. The presence of older industrial lands (e.g. brownfields) that exhibit deficiencies but provide opportunities for redevelopment;
- 2. The intent of this Plan is to recognize the entire County as a Community Improvement Area eligible for the establishment of one or more Community Improvement Project Areas. A local Municipality may implement measures for Community Improvement including, but not limited to:
 - a. The designation of Community Improvement Project Areas by By-law and the preparation of Community Improvement Plans for one or more project areas.
 - b. Scheduling community improvement projects in accordance with municipal budgets.
 - c. Enforcement of the Property Standards By-law.
 - d. Utilizing senior government funding programs and/or partnering or soliciting financial support or contributions in kind from the public or private sector.
 - e. Supporting, through the development of land use and design criteria, proposals for conversion, infill, redevelopment or intensification of land or buildings.
 - f. Pursuant to Section 28 (3) of the Planning Act, a Local municipality may acquire and clear land for the purposes of implementing a program of community improvement.
 - g. Preparing appropriate policies and guidelines to direct streetscape improvements in residential, commercial and industrial areas.
 - h. Providing and encouraging buffering techniques to reduce the impact of incompatible land uses using mechanisms such as site plan control and development permits.
 - *i.* Considering the use of property tax or other financial incentives for the redevelopment of 'Brownfield', older industrial areas, commercial areas, or other areas considered suitable for redevelopment.
 - *j.* Supporting Municipal Heritage Committee and heritage conservation initiatives as set out in the heritage policies of this Plan.
 - k. Providing grants or loans to the registered Owners or assessed Owners of lands and buildings within a community improvement project area to pay for the whole or any part of the cost of rehabilitating such lands, or in undertaking other measures which conform to the community improvement plan.
 - I. To reduce flooding in hazard or flood prone lands by encouraging the conservation authorities to develop and identify a two-zone concept for flood plain management in areas of historical development.

1.2 REGIONAL CONTEXT

The SDG Regional Incentives Program and Action Plan was implemented in 2018 after a year of review and public consultations. The program supports strategic economic development initiatives in the following areas:

- Tourism, agriculture-related, agri-tourism uses, and facility improvement projects.
- Adaptive re-use of commercial, institutional, and industrial buildings.
- Development of permanent, roofed accommodations.

Regional financial incentives are available in the following municipalities:

- The Township of North Dundas
- The Municipality of South Dundas
- The Township of North Stormont
- The Township of South Stormont
- The Township of North Glengarry
- The Township of South Glengarry

The SDG Regional Incentives Program is incorporated into each local municipal Community Improvement Plan (CIP) and offers additional economic development tools. In some cases, different components of a project may be eligible for both local and County funding, subject to the general criteria outlined in Section 2.2.

1.3 SDG REGIONAL ECONOMIC GOALS

- Stimulate investment in tourism and in the agricultural sector by funding diverse, on-farm expansions and agri-tourism.
- 2. Encourage redevelopment and private sector investment in existing building stock within the County to support employment, reduce the number of vacant commercial, institutional and industrial buildings, and increase the assessment base.
- 3. Increase the amount of permanent roofed accommodations within the County to specifically accommodate for an increase in tourism establishments that cater to short-term accommodations.

1.4 SDG REGIONAL INCENTIVES PROGRAM AREA

The approved Program area includes all lands within the local municipality. These lands have been designated by Municipal By-law.

The financial incentives included in this plan may be available to registered **Owners** or **Tenants** (upon written consent of the **Owner**) of land or buildings within the Program area.

2. FINANCIAL INCENTIVES

2.0 GENERAL

The County believes that providing 50% matching grant funding is one of the most direct, predictable, and simplest ways to stimulate private sector investment; attract and retain businesses; and increase taxable assessment within the region. These grants are available to eligible property *Owners* and authorized *Tenants*, including bona fide non-profit organizations. While some bona fide non-profit organizations are eligible for funding, local municipalities and other governmental or quasi-governmental organizations; including

conservation authorities, schools, hospitals, libraries, etc., are not eligible for funding. See Section 2.2 for further details.

Where a property is eligible for local municipal funding through one element of the local CIP (e.g. Façade improvement), Regional Incentives Program funding will generally not be available for the same improvement. *However*, the County may fund a different type of improvement on the same property (e.g. landscaping), as part of the overall project.

An application for any financial incentive program contained within the Regional Incentives Program must include plans, estimates, contracts, reports and other details, as required to satisfy the Regional Incentives Program Approvals Committee and Council.

Funding under the Regional Incentives Program will flow to the local municipality where the successful application is situated and not to the applicant. Eligible grants will then be dispersed from the municipality to the applicant(s).

Grant payments will be allocated upon completion of the Program works, final inspection and approval, and/or issuance of any required certificates.

2.1 REGIONAL FINANCIAL GRANTS

The following grants are available under this Program, subject to the availability of County resources:

- 1. Façade, Signage, and Property Improvement Grant.
- 2. Building Improvement/Restoration Grant.
- 3. Building Conversion/Expansion Grant.
- 4. Feasibility, Design, and Study Grant.
- 5. Planning Application and Permit Fees Grant.

The Regional Incentives Program is a collaborative effort between the County and its local municipalities. Applications will generally be received and initially reviewed by staff of the local municipality. Subsequently, applications will be reviewed by County staff and forwarded to the Regional Incentives Program Approvals Committee. The Regional Incentives Approvals Committee shall be responsible for recommending the approval of Regional Tourism grants to County Council. Final approval for all grants shall rest with County Council, who shall receive a summary report of all recommended grants as soon as reasonably possible after each Committee meeting. Subsequent to Council approval, the Regional Incentives Program Approvals Committee shall advise applicants of the success of their applications.

The composition of the Regional Incentives Program Approvals Committee is as follows:

- Three (3) members of County Council (must include the Warden or Warden's designate), appointed by County Council for a 2-year term. One of the members of County Council will act as Committee Chair.
- Two lay members, who are residents of SDG, appointed by County Council for a 2-year term.

County staff members may from time to time be asked to participate in the proceedings of a Committee meeting to provide clarification, support, or guidance. Under no circumstances shall non-Committee members vote on matters before the Committee.

Meetings will be subject to the protocols followed by Committees of Council.

Detailed information about each type of incentive is found in Section 2.3. Each year, the Regional Incentives Program Approvals Committee will determine specific intake dates and amounts available for each intake date.

2.2 GENERAL CRITERIA

- a) Eligible **Owners** and authorized **Tenants** of lands and buildings within the area designated within the local By-law may for funding under the Regional Incentives Program
- b) The type of property or use subject to an application must be clearly identified as eligible. Generally, this includes properties with a full or partial commercial designation, or properties designated as agricultural, outdoor/recreational, etc.
- c) To be eligible for funding, proposed projects must demonstrate some level of improvement over the existing conditions and not simply represent a **Life-cycle replacement**.
- d) All projects must demonstrate consistency with one or more of the SDG Regional Economic Goals identified in Section 1.3.
- e) All proposals must demonstrate conformity with the Official Plan and local Zoning By-law.
- f) To be eligible for funding, non-profit organizations must be incorporated.
- g) Non-profit organizations, whose annual budgets are comprised of greater than 50% funding from the County or a local municipality, are ineligible under this Program.
- h) Local municipalities, other governmental or quasi-governmental organizations are ineligible under this Program.
- i) All applicants are required to disclose all project funding sources. This Program will not fund the portion of a project being funded by a local CIP. However, complementary aspects of the same project may be eligible for funding.
- j) Successful applicants are required to enter into an Agreement with the County and the local municipality.
- k) A property may be eligible for multiple grants (See Section 2.1), however the total combined value of all grants approved for a single project will not exceed \$50,000 per property.
- I) Successful applicants are ineligible to participate in the Program again for two (2) calendar years.
 - *By exception, applicants who received funding for phased projects prior to 2021, will be eligible to apply during the 2021 intake period, for additional phases of their ongoing projects. All eligible applications will be considered on a competitive basis. There is no guarantee of funding for any of the applicants.
- m) With the exception of the *Feasibility, Design, & Study Grant* and the *Planning Application and Building Fee Grant*, grants will not be applied retroactively to works started prior to the application intake date.
- For grant programs involving the reimbursement of fees, said fees must be paid in full by the applicant prior to being reimbursed. Proof of payment will be required during the final reporting processes.
- o) At the time of application, applicants must demonstrate that there are no outstanding building

- permit(s), property standards orders, property tax arrears, or any other outstanding municipal/County accounts receivable.
- p) All outstanding building permits, property standards orders, property tax arrears, or any other outstanding municipal/County accounts receivable on the subject property must be rectified before grant money will distributed to an Applicant.
- q) All works approved under this Program shall comply with all relevant municipal policies and standards, including zoning, design guidelines (if any) and will be subject to planning and development approvals and building permits pursuant to the Ontario Building Code.
- r) All works approved for funding under this Program must be completed within twelve (12) months from the execution of the Agreement between the applicant, the County and the local municipality.
- s) Applicants may apply in writing to the Review Committee for an extension to complete their projects however the maximum extension is six (6) months (i.e. 18-months from the date of execution of the funding Agreement).
- t) The County reserves the right to discontinue any of the grant programs at any time. Notwithstanding, Applicants with approved grants will receive funding, provided they complete their project in accordance with their funding Agreement.
- u) Funding will not be provided for any labour supplied by the Applicant, either personally or via a company or person associated with the Applicant.
- v) Applicants must submit at least (2) written estimates for all work.
- w) Final grant totals will be determined according to the following:
 - 50% of the total invoices up to the maximum established within the funding Agreement.
 - Taxes are not eligible for reimbursement.
 - Additional expenditures incurred by Applicants exceeding the amounts specified in the funding Agreement do not qualify for funding.
 - Final grant totals will be adjusted to reflect 50% of amount established within the funding Agreement or final invoice, **whichever is lower.**

2.3 Regional Financial Grants Details

2.3.1 Façade, Signage, and Property Improvement Grant

Objective

To assist with improvements to a building's Façade or signage, or to assist with other eligible improvements to private property (i.e., parking and landscaping).

Grant Amount and Details

3BFaçade Improvement Project — may cover 50% of eligible costs to a maximum of \$10,000.

Maximum value may increase to \$12,500 if outdoor art (i.e. murals) is a component of the project; and/or if the building has more than one street address and/or storefront, more than one wall visible from a public street, or fronts onto a laneway or parking lot.

Eligible Façade Improvement costs may include:

1) Enhancements or improvements to exterior building treatments such as brickwork,

cladding, siding, cornices, eaves, parapets, windows, doors, lighting, and awnings.

- 2) Exterior painting where a clear enhancement is made.
- 3) Chemical or façade cleaning.
- 4) The installation of permanent Outdoor Art; including items such as murals; sculptures; paintings; local heritage-based art pieces and displays; and other types of artwork that will promote local heritage, improve aesthetics and enhance tourism.
- 5) Redesign of entrances including changes to improve accessibility.
- 6) Other similar improvements or repairs required to enhance a building Façade.

Signage improvement project – For a signage improvement project, improvements to the main storefront sign of buildings are eligible. A grant may cover 50% of eligible costs to a maximum of \$2,500. The maximum value may increase to \$5,000 if the building has more than one street address and/or storefront; more than one wall visible from a public street; or fronts onto a laneway or parking lot.

Signage Improvement grants are intended to assist applicants with the replacement and updating of existing commercial signage and to help new business owners to implement new commercial signage elements. Commercial signage must be representative of the business' activities; and must comply with all respective municipal requirements and Building Code Standards.

5BProperty improvement project - may cover 50% of eligible costs to a maximum of \$10,000.

Eligible Property Improvement costs may include:

- 1) Addition of landscaping features such as plants, sod, trees, and vegetation.
- 2) Addition of permanent landscaping elements such as fencing, benches, planters, and lighting.
- 3) *Addition of new parking/upgrades to existing parking areas.
- 4) *Improvements to rear building entrances and rear parking areas.
- 5) Addition of walkways.
- 6) Such other similar improvements and repairs that may be necessary to improve a property.
- 7) Property Improvements to facilitate new build construction, for the purpose of business expansion, including such elements as excavation work, land clearing and private water and waste-water installation (wells, septic tanks).
 - *Note that standalone parking lot improvement (e.g. asphalting) will not be approved. Applications involving parking lot improvements must be part of an application involving other property improvements.

2.3.2 Building Improvement/Restoration Grant

Objective:

To assist with the improvement of existing buildings to improve aesthetics, bring buildings up to current Building or Fire Code standards, and/or improve accessibility.

Grant Amount and Details

Building Improvement/Restoration project - may cover 50% of the eligible cost to a maximum of \$10,000. The following projects may be eligible. Note that project elements deemed to be **Life-cycle replacements** will not be funded.

Eligible Building Improvement costs may include:

- 1) Structural repairs to walls, ceilings, floors, and foundations.
- 2) Interior restoration and design.
- 3) Repair/replacement/installation of building infrastructure, such as roofing, windows, and doors.
- 4) Repair/replacement/installation of plumbing, electrical, HVAC, and fire protection systems.
- 5) Weatherproofing.
- 6) Accessibility improvements.
- 7) Any other improvements that may bring a building up to code, or address health, safety, or risk management issues.
- 8) The services of a professional engineer, architect or planner to design and implement the project.

2.3.3 Building Conversion/Expansion Grant Objective

To assist with the large-scale conversion, or expansion, of existing vacant space into new commercial, industrial, or mixed-use, agricultural-related uses, etc.

Grant Amount and Details

- a) **Projects under 5,000 square feet** are eligible for reimbursement of 50% of eligible costs to a maximum amount of \$20,000.
- b) **Projects over 5,000 square feet** are eligible for reimbursement of 50% of eligible costs to a maximum amount of \$50,000.

Eligible Building Conversion and Expansion costs may include:

- 1) Conversion of upper-storey space (whether vacant, office, commercial or other non-residential use) into new residential units.
- 2) Conversion of a building or a unit in a building into a hotel, inn or bed and breakfast.
- 3) Expansion of existing eligible uses to increase the gross floor area.
- 4) Environmental studies which are related to the conversion.
- 5) The services of a professional engineer, architect or planner to assist with the design and implementation of the project.

2.3.4 Feasibility, Design, and Study Grant

Objective

To financially assist with the completion of studies and plans to support a new business or development project.

Grant Amount and Details

50% of eligible costs to a maximum of \$2,000 for the following types of plans or studies:

Eligible Feasibility, Design and Study costs may include:

- 1) Concept plans.
- 2) Site plan drawings.
- 3) Feasibility studies.

- 4) Environmental studies.
- 5) Structural analyses.
- 6) Evaluation of existing and proposed mechanical, electrical and other building systems.
- 7) Traffic Impact Assessments.
- 8) Market analyses.
- 9) Business plans.
- 10) Any other study or plan as approved.

2.3.5 Planning Application and Building Permit Fee Grant

Objective

To assist with a portion of the fees required for planning applications or building permits in relation to an improvement project.

Grant Amount and Details

This grant may cover 50% of the municipal and/or County portion of the eligible cost to a maximum of \$2,500 including:

- Municipal and County planning application fees, including minor variances, site plans, zoning by-law amendments or Official Plan amendments.
- Municipal building permit fees or change of use permits.

3 MONITORING, TERM, AND AMENDMENTS

A variety of materials have been developed to assist with the implementation of the Regional Incentives Program, including marketing and promotional aids, information and guidelines for applicants, etc. While these documents are an integral part of the Program, they are not included here, do not form part of this document, and may from time to time be amended by the County without the need for an amendment to this document.

The SDG Regional Incentives Program follows the term and review cycle detailed in the local CIP. Technical amendments will be permitted at the discretion of the local municipality. Any change to the SDG Regional Incentive Program area or to the value or type of financial programs will require consultation and approval by the County and will require an amendment to the local CIP in accordance with Section 28 of the *Planning Act*.

4 **DEFINITIONS**

Agriculture-related uses are farm related commercial and industrial uses that are directly related to farm operations in the area, support agriculture, benefit from being in close proximity to farm operations, and provide direct products and/or services to farm operations as a primary activity, in accordance with the Provincial Policy Statement.

Agri-tourism include farm-related tourism uses, including limited accommodations such as a bed and breakfast establishments, that promote the enjoyment, education or activities related to the farm operation, in accordance with the Provincial Policy Statement.

Façade refers to the front of a building and/or other exterior walls that are exposed to the public. Refers to the overall or multiple design element(s) of a building, not a single aspect.

Life-cycle replacement refers to a change to a building or property that is not a material improvement. Put another way, replacing "like for like" is considered a life-cycle replacement. Examples include:

- 2.3.5.1.1 Replacing worn-out windows is a life-cycle replacement. However, restyling, returning heritage features, or making the windows more attractive can be considered a material property improvement.
- 2.3.5.1.2 Replacing worn-out shingles is a life-cycle replacement. However, changing a roofline or covering an extension or remodel could be considered a material property improvement.

What is a life-cycle replacement is strictly within the purview of the Regional Incentives Program Approvals Committee.

Roofed Accommodations are defined as four-season short term, permanent fixed roof accommodations within or as an extension to existing buildings and includes premises such as hotels, motels, and Bed and Breakfast establishments.

Owner refers to the registered owner of the lands and includes any successors, assignees, agents, partners or affiliated corporations.

Tenant refers to the person(s) or entity who legally occupies or possesses a property under lease from the **Owner.**

UNITED COUNTIES OF PRESCOTT & RUSSELL Rd McNaughton Rd UNITED COUNTIES OF PRESCOTT & RUSSELL Sabourin Cailloux Stewart's Glen Rd 9 Irvine Rd DUNVEGAN Township of **North Glengarry** DALKEITH Legend Regional Incentives
Program Area MAXVILLE LOCHIEL =417 Highway GLEN SANDFIELD —

√9

✓ County Road Township Road GREENFIELD -Private/Other Road DOMINIONVILLE Road Allowance / Seasonal Road - Under Construction Railroad GLEN ROBERTSON Settlement Area ALEXANDRIA 10 Township Boundary APPLE HILL 1:110,000 SDG Stormont, Dundes and Clengary,
with Data supplied under tuence by Membe
of the Ontario Geospatial Data Exchange

May 2018.

APPENDIX 6: REGIONAL INCENTIVES PROGRAM AREA FOR THE TOWNSHIP OF NORTH GLENGARRY